Brantley County Disaster Recovery and Redevelopment Plan

BASE PLAN









This plan was prepared by Hagerty Consulting, Inc. under grant award #NA14NOS4190117 to the Georgia Department of Natural Resources from the Office for Coastal Management, National Oceanic and Atmospheric Administration. The statements, findings, conclusions, and recommendations are those of the author(s) and do not necessarily reflect the views of DNR, OCM or NOAA.

Brantley County Disaster Recovery and Redevelopment Plan

Signature of Adoption

This document was adopted in accordance with federal, state, and local guidelines regarding disaster recovery and coordination practices. The document was developed to ensure safe and methodical recovery and redevelopment from incidents affecting populations in Brantley County. By signature, the entities below accept this document as a standard practice for disaster recovery and redevelopment coordination.

	Date	
Chairman, Brantley County Board of Commissioners		
	Date	
Vice Chairman, Brantley County Board of Commissioners		

Record of Changes

Change Number	Section	Date of Change	Individual Making Change	Description of Change

Table of Contents

BRANTLEY COUNTY DISASTER RECOVERY AND REDEVELOPMENT PLAN	3
Signature of Adoption	3
RECORD OF CHANGES	4
CHAPTER I: INTRODUCTION	8
Purpose	8
Scope	8
Applicability	ģ
Brantley County Profile	ģ
Recovery Phases Phase 1: Pre-Disaster Recovery Planning Phase 2: Short-Term and Intermediate-Term Recovery Phase 3: Long-Term Recovery and Redevelopment	10 10 10 10
CHAPTER II: RECOVERY AND REDEVELOPMENT VISION, VALUES, AND GOALS	11
Vision	11
Disaster Recovery and Redevelopment Values	11
Priority Issues	12
Pre-Disaster Goals and Objectives	12
Short and Intermediate-Term Recovery Disaster Goals and Objectives	12
Long-Term Recovery and Redevelopment Disaster Recovery Goals and Objectives	13
CHAPTER III: SITUATION AND ASSUMPTIONS	14
Situation	14
Assumptions	14
CHAPTER IV: CONCEPTS OF OPERATIONS	15
Overview	15
Transition from Response to Recovery	15

	16
Recovery Committee	17
Local Disaster Recovery Manager	17
Recovery Liaison Officer	17
Recovery Legal Officer	17
Recovery Safety Officer	17
Recovery Public Information Officer	17
Recovery Operations Section	18
Recovery Planning Section	18
Recovery Logistics Section	18
	18
	18
Federal Disaster Recovery Coordinator	18
Recovery Support Functions	19
	19
Recovery Support Function 1: Disaster Recovery and Redevelopment Assistance Coordination and Planning	19
Recovery Support Function 2: Economic Development	20
Recovery Support Function 3: Health and Social Services	20
	21
	22
· ··	22
	23
Recovery and Redevelopment Operations	24
	24
	24
Activation/Demobilization	24
,	24
	25
CHAPTER V: PLANNING AND REGULATORY GAPS NEEDS ANALYSIS	26
CHAPTER VI: FINANCING RECOVERY AND REDEVELOPMENT	28
Introduction	28
Available Financing	28
	28
Federal Resources, Grants, and Loans	28
Commercial Financing	29
Pre-Established Recovery Contracts	29
Private, Non Profit, and Other Resources	29
Finance Operations	29
•	29
· · · · · · · · · · · · · · · · · · ·	30
· · · · · · · · · · · · · · · · · · ·	30
CHAPTER VII: PLAN MANAGEMENT AND MAINTENANCE	31
APPENDIX I: ACRONYMS	32

APPENDIX II: BRANTLEY COUNTY HAZARD PROFILE	34
APPENDIX III: DISASTER RECOVERY CENTERS	37
Purpose	37
DRC Overview	37
DRC Participation	37
Operational Roles and Responsibilities	38
Operating Principles	39
Command	39
Planning	40
Operations	41
Logistics	42
Finance/Administration	43
Attachment A – Client Sign-In Sheet	44
Attachment B - Triage: Client Routing Form	45
Attachment C - Client Count Summary	46
ATTACHEMENT D - Station Tally	47
ATTACHMENT E - WEEKLY STATION SUMMARY	48
ATTACHMENT F - CLIENT DAMAGE SURVEY	49
ATTACHMENT G - SAMPLE FLOOR PLAN	50
APPENDIX IV: MODEL PRE-EVENT RECOVERY ORDINANCE	51
APPENDIX V: RECOMMENDATIONS	34
APPENDIX VI: DISASTER FUNDING PROGRAMS	36

Chapter I: Introduction

The Brantley County Disaster Recovery and Redevelopment Plan (DRRP, or Plan) is developed to facilitate the County's recovery from emergencies causing significant impact. This DRRP is an all-hazards document to establish a comprehensive plan for managing recovery and redevelopment efforts within Brantley County.

For the purposes of this Plan, the definition of "recovery" aligns with the National Disaster Recovery Framework's (NDRF) definition, described as:

Those capabilities necessary to assist communities affected by an incident to recover effectively, including, but not limited to, rebuilding infrastructure systems; providing adequate interim and long-term housing for survivors; restoring health, social, and community services; promoting economic development; and restoring natural and cultural resources.

Redevelopment is defined in the NDRF as:

Rebuilding degraded, damaged or destroyed social, economic and physical infrastructure in a community, State or Tribal government to create the foundation for long-term development.

Response, recovery, and redevelopment operations will begin and end at the local level. This Plan recognizes that local governments are primarily responsible for these post-disaster operations, and recovery and redevelopment will occur at the direction of the local community.

This Plan recognizes a significant event may quickly overwhelm local resources. State assistance may be provided upon the request of the local government. Federal assistance is supplemental to and requested by the state. This Plan provides the framework for the coordination required for this assistance.

Acting as a guidance document, this DRRP outlines a framework for successful community recovery and redevelopment. The Plan includes recovery-planning work that can begin before a disaster occurs and help make local government more resilient and prepared.

Purpose

The Brantley County DRRP provides the framework for Brantley County in coordination with local, state, federal government agencies, non-governmental agencies, and the private sector to coordinate disaster recovery and redevelopment across the county. The Plan has three primary purposes:

- 1. Outline a framework to assist Brantley County in managing a community recovery after a disaster.
- 2. Identify current and future projects and priorities that will increase community resilience from future disasters.
- 3. Provide the organization and coordination necessary for the county to recover and redevelop.

The goal of recovery and redevelopment is to return populations, infrastructure, and natural and cultural resources not necessarily to pre-disaster conditions, but to better and more resilient conditions as quickly as possible following a disaster.

Scope

This Plan provides guidance to Brantley County, its municipal jurisdictions, and partners in the public, private, and nonprofit sectors, following major and catastrophic disasters. It identifies tasks for key agencies and organizations, as well as for coordinating and supporting agencies in Recovery Support Function (RSF) roles. This Plan should be used

as a guiding document during the recovery and redevelopment phases of an event, and considers preparedness priorities to support future recovery.

The DRRP is *not* a tactical plan or field manual. It provides a scalable and flexible framework for organization and provides decision-making tools that may be effectively deployed against unknown and unpredictable threats.

Applicability

The concepts and principles of the DRRP may apply to any incident, whether natural or human-caused, which may have recovery consequences, whether or not it results in a Presidential Disaster Declaration or Governor's State of Emergency. In addition, it is important to recognize not all of the Plan's elements will be activated for every incident.

Brantley County Profile

Brantley County covers approximately 447 square miles and is located in southeastern Georgia. The County is bordered on the northwest by Pierce County, on the northeast by Wayne County, and on the east by Glynn County, on the southeast by Camden County, on the southwest by Charlton County, and on the west by Ware County. Brantley County is home to just over 20,000 people.

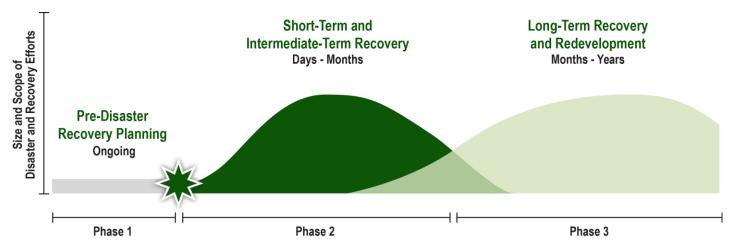
Brantley County is not a sheltering county for large storms that will effect coastal residents, but the County will serve as a major evacuation throughway and roads will quickly become overcrowded in the event of an evacuation from nearby coastal counties. In the County, there are 4.8 square miles of river and 600 miles of road. Of the total road mileage, 100 miles are paved and 500 miles are unpaved. In Brantley County, there are 3,740 mobile homes, many that exist in the Satilla River floodplain. The major economic industry in the area is timber.



Given its geography, building, and infrastructure components, as well as its relationship to the coast, Brantley County is subject to a number of hazards, including hurricanes, tornadoes, fires, and transport incidents. A summary of probable hazards as well as Brantley County's vulnerability to specific hazards are outlined in **Appendix II**. The risks and hazards in **Appendix II** are summarized from a risk analysis completed by the Georgia Department of Natural Resources (Georgia DNR) partnered with The Polis Center in 2015 for the County.

Recovery Phases

Recovery for Brantley County includes three phases: pre-disaster recovery planning, short-term and intermediate term recovery, and long-term recovery and redevelopment. The phases are outlined below.



PHASE 1: PRE-DISASTER RECOVERY PLANNING

During pre-disaster recovery planning, or the "preparedness" phase, Brantley County will work with community leaders to establish priorities, identify weaknesses, and create a common platform to guide recovery decisions and activities.

PHASE 2: SHORT-TERM AND INTERMEDIATE-TERM RECOVERY

Short-term recovery concerns include managing and containing immediate impacts of an event on community systems and beginning to return these systems back to operating standards.

Intermediate-term recovery involves returning individuals and families, critical infrastructure, and essential government or commercial services back to a functional state, although not necessarily to a pre-disaster state.

Short- and intermediate-term recovery operations often overlap, and for the purposes of this plan will be presented together.

PHASE 3: LONG-TERM RECOVERY AND REDEVELOPMENT

Long-term recovery works to return to "near normal" or "new normal" conditions after a disaster or emergency, including restoring economic activity and rebuilding community facilities and housing. Long-term recovery can take several months or years.

Related, the redevelopment of Brantley County after a disaster will be driven by local government at the direction of community leadership, with a vision of long-term sustainability and increased community resiliency. In other words, the redevelopment of Brantley County will work alongside long-term recovery with a focus on rebuilding and redeveloping the County to a state where future disasters will not cause as much damage or harm. This process will take years and should be ever-changing to accommodate new ideas.

Chapter II: Recovery and Redevelopment Vision, Values, and Goals

Vision

After a disaster, Brantley County will maintain local control over post-disaster recovery and redevelopment operations, while seeking State, federal, and private sector contract support where needed. The County intends to partner with the whole community to restore community functions, rebuild lives, revitalize impacted areas as needed and achieve self-sufficiency, sustainability, and resilience for Brantley County, its residents and businesses, in the long-term.

Disaster Recovery and Redevelopment Values

The following values will guide Brantley County's recovery and redevelopment.

1. Local Ownership of Recovery

Although it is anticipated that state, federal, nongovernmental, and private sector assistance will be needed to support Brantley County, local leadership will be responsible for organizing, coordinating, and advancing recovery for the county.

2. Whole Community Approach

The DRRP uses a collaborative and inclusive approach to address long-term recovery in an effective and efficient manner.

3. Individual and Family Empowerment

All community members must have equal opportunity to participate in community recovery and redevelopment efforts in a meaningful way.

4. Pre-Disaster Recovery Planning

The speed and success of recovery will be enhanced by establishing a recovery process and protocols before a disaster. All stakeholders should be involved in pre-disaster planning to ensure a coordinated and comprehensive planning process and to develop the relationships that will increase the effectiveness of post-disaster collaboration and enable unified decision-making.

5. Partnerships and Inclusiveness

Partnerships and collaboration across groups, sectors, and governments promote a successful recovery process. Partnerships and inclusiveness are vital for ensuring that all voices are heard from all parties involved in disaster recovery and that all available resources are brought to the table.

6. Public Information

Clear, consistent, culturally appropriate, and frequent communication initiatives promote successful public information outcomes, which is essential in ensuring everyone in the community has accurate and up to date information throughout the recovery and redevelopment process.

7. Resilience and Sustainability

A successful recovery will minimize the community's risk to future hazards and strengthens its ability to withstand and recover from future disasters.

8. Psychological and Emotional Recovery

A successful recovery process addresses the full range of psychological and emotional needs of the community as it recovers from the disaster through the provision of support, counseling, screening, and treatment, when needed.

Priority Issues

Brantley County has identified the following issues for priority consideration in disaster recovery and redevelopment.

- 1. Public Safety
- 2. Communication with Neighboring Counties
- 3. Community and Citizen Preparedness
- 4. Resource Identification and Availability
- 5. Infrastructure Readiness and Repair
- 6. Continuity of Government
- 7. Rebuilding More Resilient

Pre-Disaster Goals and Objectives

This section outlines key pre-disaster objectives for Brantley County.

- 1. Establish a Recovery Planning Committee (RPC), identify critical community stakeholders, maintain pre-disaster coordination, and enhance relationships with the whole community.
- 2. Establish a resilient and sustainable land use and zoning program.
- Understand, streamline, and coordinate regulatory and statutory approvals and permitting processes for recovery.
- 4. Inventory critical infrastructure and resources and assess capabilities and gaps.
- 5. Determine the siting of a debris deposit location in Brantley County and delegate debris management responsibilities.
- **6.** Set up stand-by recovery contracts, and assess potential issues with post-disaster recovery contracting and resource procurement.
- 7. Establish, maintain, and enhance government continuity capabilities.
- 8. Train and exercise recovery operations.
- 9. Look for opportunities to mitigate against risk and build resilience.
- **10.** Train on current requirements, procedures, timelines, and benefits of the Federal Emergency Management Agency (FEMA) Individual and Public Assistance Programs.
- 11. Support Continuity of Operations planning (COOP) planning with local businesses.
- **12.** Develop financial reserves for the initial phase of a disaster.

Short and Intermediate-Term Recovery Disaster Goals and Objectives

This section outlines key short-term and intermediate-term recovery disaster objectives for Brantley County.

- 1. Provide adequate sheltering and temporary housing for all affected county residents.
- 2. Ensure public safety systems remain operational and effective.
- 3. Facilitate the safe return of Brantley County residents following an evacuation.
- 4. Restore critical infrastructure, including communication systems.
- 5. Plan for long-term recovery and redevelopment.
- 6. Implement resilient building codes and land-use.

Long-Term Recovery and Redevelopment Disaster Recovery Goals and Objectives

- 1. Strengthen the County's economic and industrial base through partnership with the private sector, including permanent return of jobs, tourism, and capital investments while looking at new opportunities and investment.
- 2. Work to establish land use policy changes that will help Brantley County take advantage of the opportunities to change previous development decisions in both pre- and post-disaster states.
- 3. Develop new, permanent, sustainable, and accessible housing that meet the needs of the community.
- **4.** Determine appropriate placement of critical infrastructure and public facilities to meet community needs and promote resilience from future events.
- **5.** Protect socially and economically vulnerable populations by ensuring a smooth transition of health and social services from short-term recovery operations to long-term redevelopment assistance.
- **6.** Protect, restore, and preserve the unique ecosystems and historical assets of Brantley County to ensure successful redevelopment and citizens' quality of life.
- 7. Re-establish tax revenues and other county income sources.







Figure 2-1: Brantley County community members identified their top priorities for recovery and redevelopment throughout all phases of an event.

Chapter III: Situation and Assumptions

Situation

Disaster recovery typically occurs in phases with initial efforts dedicated to helping those affected meet immediate needs for housing, food, and water. As homes and businesses are repaired, people return to work and communities continue with cleanup and rebuilding efforts. Depending on the magnitude of disaster, many government agencies, volunteer organizations, and private sector companies cooperate to provide assistance and support. Regardless of a disaster's size, some individuals, families, and communities will be hit harder than others. Long-term community recovery addresses these ongoing needs by taking a whole community, long-term view of critical recovery needs, and coordinating the mobilization of resources at the federal, state, county, and community levels, as required.

Assumptions

The following assumptions provide additional context regarding post-disaster recovery expectations:

- 1. Large and small-scale disasters will occur in Brantley County. The DRRP will be activated as a response to any disaster within the county requiring a long-term community recovery and redevelopment.
- Activation of the DRRP assumes other response and short-term recovery operations are already underway
 guided by the National Response Framework (NRF) as well as the County's Emergency Operations Plan (EOP)
 and associated Emergency Support Functions (ESFs). Recovery activities may occur while response activities
 are still ongoing.
- 3. Volunteer organizations active in the county and in the surrounding area will implement disaster relief programs.
- 4. Local jurisdictions will have primary responsibility for recovery operations in their jurisdictions; county agencies and partners will provide support and expertise as needed county-wide. Prior to or concurrent with activation and implementation of the DRRP, local government emergency response and recovery plans will be activated, where relevant and appropriate.
- 5. Brantley County will coordinate with local jurisdictions following a the activation of the DRRP. County officials will also provide recovery support and coordination to county agencies, who will also be recovering from the major disaster.
- 6. The DRRP, in part, or in whole, can be activated during disaster conditions. The Board of Commissioners will decide when it becomes necessary to activate the DRRP. Recovery for some small disasters will not require the county's official activation of the DRRP but will still use it as guidance.
- 7. The DRRP is a flexible document designed to accommodate recovery from many types of disasters that have the potential to harm Brantley County.
- 8. Federal assistance may be required to effectively respond to and recover from a disaster. The President of the United States may declare a major disaster or emergency, and federal assistance may become available to supplement state and local operations. These recovery programs are detailed in Chapter V and will function concurrently.
- 9. State assistance may also be required to effectively respond to and recover from a disaster.
- **10.** Brantley County will adopt the Georgia DRRP, which is based on the NDRF.
- 11. Additional assumptions may be added throughout the recovery planning process.

Chapter IV: Concepts of Operations

Overview

This plan provides a flexible and scalable framework for organization and decision making before, during and after all-hazards incidents causing a significant impact to infrastructure, housing, the economy, and the health, social, cultural, historic and environmental framework of the community. The DRRP has a myriad of potential options for implementation, depending on the scope and scale of an incident. The DRRP provides some tactical tools for the implementation of recovery programs following emergencies. It is a tool to help guide recovery and redevelopment throughout the entire process.

Transition from Response to Recovery

Recovery activities begin soon after a major incident occurs and they overlap with response activities. Some recovery activities should begin as soon as a disaster is anticipated, prior to its occurrence, to ensure an effective recovery. At some point in the response to a disaster, the emphasis of the activities shifts from response to recovery as the requirements to save lives, protect property, and protect public health and safety diminish.

Disaster operations vary based on the nature, scope, and complexity of the specific incident. Therefore, the timing of the transition from the response to initial recovery operations and then to long-term recovery and redevelopment will vary from incident to incident. During response and in the early stages of recovery, RSFs may be deployed while ESFs are still operational and the two may coexist until the ESFs fully demobilize.

	Response	Short and Intermediate- Term Recovery	Long-Term Recovery and Redevelopment
Incident Contained	No	Mostly or Completely	Yes
Life Safety Issues	Yes	Contained	No
Overall Goals	Contain the incident to protect life-safety and property	Provide support to people and businesses impacted by the disaster	Restoration of services returning the community a pre-disaster, or better, condition
Duration After Incident	A few days, at most a few weeks	Days to Months	Months to years

Table 4-1: Transition from Response to Recovery

Recovery Organization

Figure 4-2 outlines the County's organizational structure for managing recovery. Modeled after the Incident Command Structure (ICS), the organization is meant to be scalable, and not all positions, sections, and groups will be activated for every event.

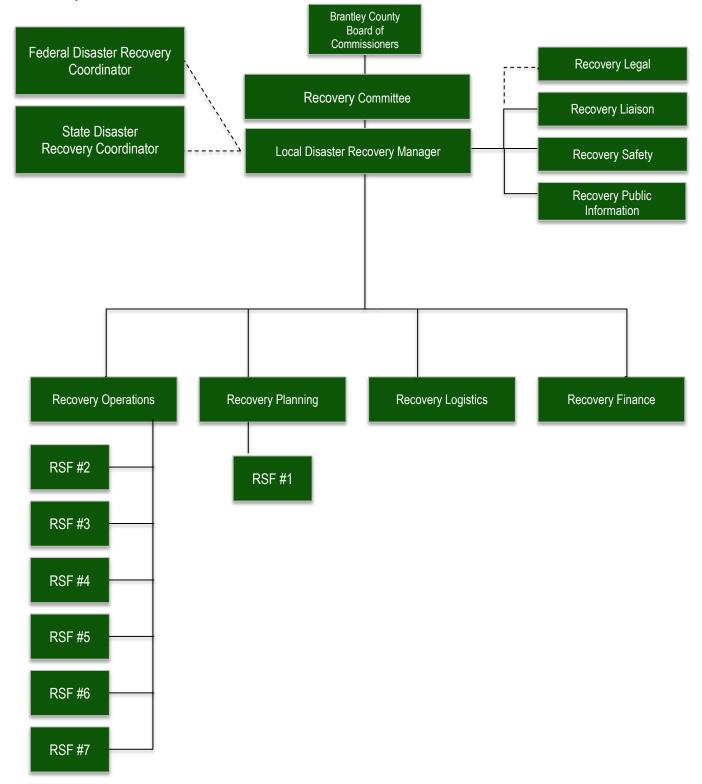


Figure 4-2: Recovery Organization in Brantley County

RECOVERY COMMITTEE

The Recovery Committee will help decide recovery activities, give policy guidance, and help determine priorities during the recovery process. The Recovery Committee should include people from both the public and private sector, and at a minimum should include the coordinating agency of each RSF (listed in order of RSFs): RSF 1: Community Planning & Capacity Building - Brantley County Emergency Management Agency, RSF 2: Economic - Brantley County Development Authority, RSF 3: Health & Social Services - Brantley County Emergency Medical Services, RSF 4: Community Development, Planning & Housing - Brantley County Planning Commission, RSF 5: Infrastructure - Brantley County Manager, RSF 6: Natural & Cultural Resources - Satilla Riverkeeper, and RSF 7: Voluntary Organizations Active in Disasters - Brantley County Firefighter's Association. Additionally, the committee will have members with relevant professional experience and expertise and include people that geographically represent areas impacted by the disaster. The Recovery Committee members are appointed by the Board of Commissioners.

LOCAL DISASTER RECOVERY MANAGER

The Local Disaster Recovery Manager (LDRM) serves as the lead for coordination and command of the county-wide recovery efforts. The LDRM will either be the County Manager or his designee. The LDRM will chair the Recovery Committee and request resources as necessary to support recovery efforts. The LDRM will work with *RSF-1: Community Planning and Capacity Building* to set the overall direction and objectives for recovery, review, and approve the plans for RSF-2 through RSF-7, and liaise with state and federal officials to identify additional resources necessary to support recovery operations. The LDRM serves as the primary point of contact for disaster recovery coordination and implementation with the State of Georgia and the Federal Government. The LDRM will liaise directly with the State Disaster Recovery Coordinator (SDRC) and the Federal Disaster Recovery Coordinator (FDRC).

RECOVERY LIAISON OFFICER

The LDRM may choose to appoint a Recovery Liaison Officer (Liaison). The Liaison serves as a point of contact for agencies and organizations working with the County during recovery. The Liaison will provide logistical and communications support to coordinate within the County and among the supporting agencies, and recommend courses of action as necessary. At first, the LDRM will likely serve as the Liaison, though he or she may designate a separate Liaison as necessary. The Liaison, like the LDRM, must know the participating regional agencies and organizations that the Recovery Committee will coordinate with during recovery operations.

RECOVERY LEGAL OFFICER

The Recovery Legal Officer (Legal Officer) provides counsel to the Recovery Committee on any legal issues that may arise during recovery operations. The Legal Officer has the ability to develop special legislation or executive orders supporting the overall mission of the Recovery Committee. The Legal Officer will identify federal, State, County, and municipal ordinances, statues, or regulations that may impact Recovery Committee goals, objectives, or tactics. The Legal Officer also coordinates with the Recovery Public Information Officer (RPIO) to review Recovery Committee press releases and public statements for legal implications.

RECOVERY SAFETY OFFICER

The Recovery Safety Officer (Safety Officer) is responsible for monitoring and assessing hazardous and unsafe working situations, and developing methods for assuring personnel safety. This applies to staff assigned to the recovery organization, including those deployed from external jurisdictions or private/non-profit organizations. The need for additional units under the command of the Safety Officer may be identified by the LDRM or the Safety Officer.

RECOVERY PUBLIC INFORMATION OFFICER

Upon activation of this plan, the LDRM may appoint a Recovery Public Information Officer (RPIO). The RPIO should have pre-established relationships with the media and community organizations that the recovery organization must communicate with during recovery. The RPIO serves as the official spokesperson for the county's recovery effort and is responsible for responding to media and general public inquiries regarding the recovery plan and its processes.

RECOVERY OPERATIONS SECTION

The Recovery Operations Section (Operations Section) oversees the execution of the RSF Plans. The Operations Section will facilitate the collection of resource needs necessary to implement approved recovery projects, and work to fulfill those requests with the Logistics Section and the Recovery Liaison or LDRM. The Operations Section will ensure approved projects are organized, and resource requests are streamlined. However, the day-to-day recovery project operations will be managed by specific agencies outlined in each RSF. Because the leaders of the Operations Section will be chosen from the Coordinating Agencies of the RSFs, depending on the size and scope of the disaster, the Recovery Committee may serve as the Operations Section.

RECOVERY PLANNING SECTION

The Recovery Planning Section (Planning Section) oversees the development of the post-disaster recovery plans. The Planning Section will collect, evaluate, and disseminate critical information about the incident to the LDRM, the Recovery Committee, County leadership, and the community. RSF-1 will serve as the Recovery Planning Section.

RECOVERY LOGISTICS SECTION

The Recovery Logistics Section (Logistics Section) is responsible for requesting, tracking, and demobilizing support that comes in to facilitate recovery operations. This section will also order resources from outside sources. The Logistics Section provides facilities, transportation, supplies, equipment maintenance and fuel, food services, communications and information technology support, and other services or assets as needed. Depending on the size and scope of the disaster, the Recovery Committee may serve as the Recovery Logistics Section.

RECOVERY FINANCE SECTION

The Recovery Finance Section (Finance Section) is responsible for tracking and coordinating payment for recovery supplies and services. In addition, the Finance Section will keep expenditure records for federal recovery programs and track recovery staff time sheets. They will ensure that the County receives all federal recovery assistance and reimbursement for which it is eligible. This section is also responsible for coordinating the pursuit of funding from various federal grant and loan programs, and for managing undesignated, unsolicited donations. Recovery Finance Section operations are detailed in Chapter V.

STATE DISASTER RECOVERY COORDINATOR

The SDRC leads disaster recovery for the State. The SDRC will be assigned by the Director of Georgia Emergency Management Agency (GEMA). Depending on the severity of the incident and anticipated scope and duration of disaster recovery efforts, the State Coordinating Officer (SCO) may fulfill the SDRC role under the Robert T. Stafford Disaster Relief and Emergency Assistance Act (Stafford Act). However, after large-scale disasters or catastrophic incidents, GEMA will appoint a separate position to ensure recovery activities are well managed while extended response and short-term recovery activities are ongoing.

FEDERAL DISASTER RECOVERY COORDINATOR

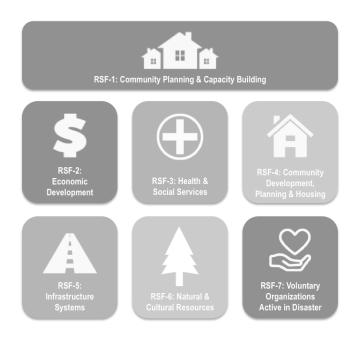
After a large-scale disaster or catastrophic incident where a federal role becomes necessary, a FDRC is appointed to facilitate disaster recovery coordination and collaboration between the federal, state, and local governments; the private

sector; and voluntary, faith-based, and community organizations. The FDRC partners with and supports the LDRM and the SDRC to facilitate disaster recovery.

Recovery Support Functions

RSFs are the coordinating structures for key functional areas of recovery assistance. Some or all of the RSFs may be activated following a disaster incident. Their purpose is to support the local community by facilitating problem solving, improving access to resources, and fostering coordination between government agencies and community partners and stakeholders on issues vital to an effective recovery and redevelopment.

Each Brantley County RSF is composed of a coordinating agency and several supporting agencies. The coordinating agency provides leadership, coordination, and oversight for the RSF, and ensures coordination of support agencies. Support agencies provide specific capabilities or resources that support the coordinating agency in executing the objectives of the RSF. Brantley County's recovery organization includes the following RSFs:



RECOVERY SUPPORT FUNCTION 1: DISASTER RECOVERY AND REDEVELOPMENT ASSISTANCE COORDINATION AND PLANNING

RSF-1 serves as the ICS equivalent of the Planning Section Chief. The Disaster Recovery and Redevelopment Assistance Coordination and Planning RSF coordinates public, private, and non-profit efforts to establish recovery priorities, adjudicate resources, and ensure buy-in from local leadership. In collaboration with the LDRM, RSF-1 will review and identify strategies to achieve community recovery objectives. RSF-1 will outline disaster-specific goals, objectives, tactics, authorities, and programs that can be leveraged to execute strategies following the disaster. RSF-1 will coordinate the resources and priorities of RSF-2 through RSF-7 to facilitate tactical recovery operations and ensure consistency with the DRRP. Additionally, RSF-1 supports the development of Recovery Action Plans from each of the other RSFs.

RSF-1 Agencies	Department / Entity
Coordinating Agency	Brantley County Emergency Management Agency
Supporting Agencies	Brantley County Development Authority Brantley County Emergency Medical Services (EMS) Brantley County Planning Commission Brantley County Manager Satilla Riverkeeper Brantley County Firefighter's Association Brantley County Sheriff's Office City of Hoboken City of Nahunta

Table 4-3: RSF-1 Coordinating and Support Agencies

RECOVERY SUPPORT FUNCTION 2: ECONOMIC DEVELOPMENT

The Economic Development RSF, RSF-2, coordinates the public, private, and nonprofit efforts to develop and implement programs and policies to sustain, rebuild, and promote business and economic opportunities resulting in an economically resilient county. This includes coordinating the local efforts with the State of Georgia and relevant federal agencies.

RSF-2 Agencies	Department / Entity
Coordinating Agency	Brantley County Development Authority
Supporting Agencies	Bayview Nursing Home Brantley County Chamber of Commerce Brantley County Development Authority Brantley County Emergency Management Agency Brantley Telephone Company, Inc. Clyde Aldridge Insurance & Tax Services CSX Dixie Egg Company Georgia Department of Transportation (DOT) Georgia Power Frye Funeral Home Heritage Bank Marshland Federal Credit Union Okefenoke Rural Electric Membership Corporation (OREMC) Plum Creek Timber Company Satilla Riverkeeper Southeastern Bank Varnes Timber Company ZBLU Berry Farm

Table 4-4: RSF-2 Coordinating and Support Agencies

RECOVERY SUPPORT FUNCTION 3: HEALTH AND SOCIAL SERVICES

The Health and Social Services RSF, RSF-3, coordinates the public, private, and non-profit efforts to implement programs and policies ensuring adequate delivery of public health, social, education, and human services to individuals and households impacted by disasters. Recovery and redevelopment involves collaboration with emergency management and other community partners to develop efficient processes and advocate for the rebuilding of public health, medical,

mental/behavioral, educational, and other social service systems to a level of functioning comparable to pre-incident levels and improved levels, where possible. In some cases, this may include providing services to individuals and households from neighboring jurisdictions displaced to Brantley County.

RSF-3 Agencies	Department / Entity
Coordinating Agency	Brantley County Emergency Medical Services (EMS)
Supporting Agencies	Bayview Nursing Home Bennett's Hometown Pharmacy Brantley Animal Rescue Coalition (BARC) Brantley County Emergency Management Agency Brantley County Health Department Brantley County School System Brantley Family Medicine Center Brantley County Sheriff's Office Camden Medical Center Concerted Services, Inc. Division of Family and Children Services (DFCS) Mayo Clinic Health System McKinney Medical Center Southeast Georgia Health System Southeast Health District Unison Behavioral Health Wayne Memorial Hospital

Table 4-5: RSF-3 Coordinating and Support Agencies

RECOVERY SUPPORT FUNCTION 4: COMMUNITY DEVELOPMENT, PLANNING, AND HOUSING

The Community Development, Planning, and Housing Recovery Support Function, RSF-4, coordinates the public, private, and non-profit efforts to develop and implement programs and policies promoting, incentivizing, or directly providing for rehabilitation and reconstruction of destroyed and damaged housing, and/or the development of new permanent housing options while adhering to applicable housing laws and regulations. RSF-4 is also responsible for coordinating sheltering efforts during short-term recovery. For both sheltering and housing efforts, this includes coordinating efforts with the State of Georgia and relevant federal agencies.

RSF-4 Agencies	Department / Entity
Coordinating Agency	Brantley County Planning Commission
Supporting Agencies	Brantley County Code Enforcement Brantley County Emergency Management Agency Board of Education Clyde Aldridge Insurance & Tax Services Concerted Services, Inc. Division of Family and Children Services (DFCS) Housing Authority of the City of Nahunta Johns Realty Marshland Federal Credit Union Southeast and Coastal Georgia American Red Cross Southeast Health District

Table 4-6: RSF-4 Coordinating and Support Agencies

RECOVERY SUPPORT FUNCTION 5: INFRASTRUCTURE SYSTEMS

The Infrastructure Systems RSF, RSF-5, coordinates the public, private, and nonprofit efforts to maintain and restore critical facilities, infrastructure systems, and related services. In the context of this plan, infrastructure systems refer to utilities, transportation, privately owned telecommunications and other communications, and debris management. This includes coordinating efforts with the State of Georgia, relevant Federal agencies, and key private sector partners.

RSF-5 Agencies	Department / Entity
Coordinating Agency	Brantley County Manager
Supporting Agencies	Advanced Disposal AT&T Brantley County Emergency Management Agency Brantley County Health Department Brantley Telephone Company, Inc. City of Hoboken City of Nahunta Georgia Department of Transportation (DOT) Okefenoke Rural Electric Membership Corporation Georgia Power MIDS, Inc. Satilla Rural Electric Membership Corporation (REMC)

Table 4-7: RSF-5 Coordinating and Support Agencies

RECOVERY SUPPORT FUNCTION 6: NATURAL AND CULTURAL RESOURCES

The Natural and Cultural Resources RSF, RSF-6, coordinates the public, private, and non-profit sector efforts to address long-term environmental and cultural resource recovery and redevelopment needs after large-scale incidents. This includes coordinating efforts with the State of Georgia, relevant federal agencies, and key private sector partners.

RSF-6 Agencies	Department / Entity
Coordinating Agency	Satilla Riverkeeper
Supporting Agencies	Georgia Hunting and Fishing Cooperation Brantley County Emergency Management Agency Brantley Historical Society Brantley County Chamber of Commerce CSX Georgia Forestry Commission State of Georgia Division of Natural Resources UGA Extension Brantley County

Table 4-8: RSF-6 Coordinating and Support Agencies

RECOVERY SUPPORT FUNCTION 7: VOLUNTEER ORGANIZATIONS ACTIVE IN DISASTERS (VOAD)

The VOAD RSF, RSF-7, coordinates the delivery of scalable recovery assistance by community organizations, nongovernmental partners, and the private sector following disasters having a long-term impact to jurisdictions and populations.

RSF-7 Agencies	Department / Entity
Coordinating Agency	Brantley County Firefighter's Association
Supporting Agencies	Brantley County Emergency Management Agency GA Baptist Association HAM Radio Operators Hickox Baptist Hoboken Baptist Hunting & Fishing Clubs Nahunta Baptist Salvation Army Southeast and Coastal Georgia American Red Cross Southside Baptist Waynesville Baptist

Table 4-9: RSF-7 Coordinating and Support Agencies

Recovery and Redevelopment Operations

Recovery Operations are detailed within each RSF. However, in general, the County's recovery and redevelopment operations include:

SHORT AND INTERMEDIATE-TERM RECOVERY OPERATIONS

Short and Intermediate-Term Recovery Operations involve managing and containing immediate impacts of an event on community systems, thereby creating an environment where long-term recovery and redevelopment activities can begin. This involves returning individuals and families, critical infrastructure, and essential government and commercial services back to a functional state, but not necessarily a pre-disaster condition, and includes such activities as:

- Initial debris management;
- Providing essential health and safety services;
- Managing congregate sheltering or other temporary housing solutions, including transitioning individuals and households from shelters to temporary housing;
- Return of medical patients to appropriate facilities in the area;
- Returning displaced populations and pets;
- Completing damage assessments;
- Standing up Disaster Recovery Centers; and
- Initial restoration of essential infrastructure.

LONG-TERM RECOVERY AND REDEVELOPMENT OPERATIONS

Long-Term Recovery and Redevelopment Operations may continue for months or up to several years. The goal underlying long-term recovery and redevelopment operations is the impacted community moving toward self-sufficiency, sustainability, and resiliency. These operations involve returning individuals and families, critical infrastructure, and essential government or commercial services back to a functional self-sufficient state, but not necessarily a pre-disaster condition. Activities may include:

- Providing individual, family centered, and culturally appropriate case management;
- Transitioning individuals and households to long-term, permanent housing solutions;
- Returning displaced populations and businesses to the community; and
- Providing job training and workforce assistance to populations in the county.

Activation/Demobilization

The process of activating and demobilizing the RSFs is described below:

ACTIVATION

- Once aware that Brantley County communities are affected by a disaster that will require recovery and redevelopment, the Board of Commissioners will activate the Recovery Committee, who will determine whether to activate the DRRP. The Board of Commissioners will first ensure the immediate emergency situations are addressed as outlined in the EOP.
- As required, the DRRP may activate following the response phase of the incident or while response activities
 are still underway.
- Once the DRRP is activated, the LDRM and Recovery Committee may activate any or all of the RSFs to return
 the County to its pre-disaster condition or to its "new normal." As this plan is scalable, some RSFs may be
 activated without an activation of the entire Recovery Plan following small disasters.
- Activate Recovery Ordinance (See Appendix III).

DEMOBILIZATION

- The LDRM, in coordination with the Recovery Committee, determines when to discontinue recovery operations and return to normal operations. This decision should be made considering the completion of long-term recovery and redevelopment operations.
- Some RSFs may demobilize before others based on the extent of the disaster.

Chapter V: Planning and Regulatory Gaps Needs Analysis

Planning and regulatory capacity is based on the implementation of plans, ordinances, and programs that demonstrate a local jurisdiction's commitment to guiding and managing growth, development, and redevelopment in a responsible manner, while maintaining the general welfare of the community. It includes emergency response and mitigation planning, comprehensive land use planning, and transportation planning, in addition to the enforcement of zoning or subdivision ordinances and building codes that regulate how land is developed and structures are built, as well as protecting environmental, historic, and cultural resources in the community. Although some conflicts can arise, these planning initiatives generally present significant opportunities to integrate recovery and redevelopment principles and practices into the local decision making process.

The following table provides a summary of the relevant local plans, ordinances, and programs already in place or under development for Brantley County.

Plan	Completion Status of Plan (In Place, Under Development, Not Currently Addressed)
Disaster Recovery and Redevelopment Plan	Under development.
Disaster Redevelopment / Reconstruction Ordinance	
Comprehensive Land Use Plan	In place.
Floodplain Management Plan	
Flood Mitigation Plan	
Watershed Management Plan	
Open Space Plan	
Storm Water Management Plan	In place.
Comprehensive Water Management Plan	In place.
Natural Resource Protection Plan	
Flood Response Plan	
Emergency Operations Plan	In place.
Continuity of Operations Plan	Not currently addressed. (Under discussion.)
Service Delivery Strategy Plan	In place.
Evacuation Plan	
Hazard Mitigation Plan	In place.
Disaster Resiliency Plan	
Capital Improvements Plan	Not currently addressed.
Economic Development Plan	
Historic Preservation Plan	
Zoning Ordinance	Not currently addressed.

Subdivision ordinance	In place.
Land Development Code	
Building Code	In place.
Comprehensive Plan	In place.

Table 5-1: County Level Plans Applicable to Redevelopment

Chapter VI: Financing Recovery and Redevelopment

Introduction

This chapter serves to identify a range of actions specific to financing recovery from incidents that have a long-term impact to Brantley County. The Recovery Finance Section provides partners, nongovernmental organizations, and community organizations with financial guidance necessary to support long-term recovery activities in the aftermath of a disaster or emergency that results in a long-term impact to the community.

Available Financing

Understanding the available tools and programs by which pre and post-disaster planning issues can expedite a resilient recovery and redevelopment. These financing programs include:

- Local Reserves and Insurance
- State and Federal Resources, Grants, and Loans
- Commercial Loans for residents and individuals
- Pre-Established Recovery Contracts
- Private, Non Profit, and Other Resources
- Lease-Purchase Financing for Local Government
- Tax Anticipation Notes for Local Government

LOCAL RESERVES, CREDIT, AND INSURANCE

Establishing reserve funds and maintaining a sound credit rating are important considerations for post disaster planning. Reserve funds will allow the county to borrow from itself to finance operations and rebuild critical facilities until federal reimbursement funds begin to come in. FEMA's Public Assistance program requires that local governments first pay for critical facility and infrastructure repairs before they can be reimbursed for those expenses. If establishing a healthy local reserve for this contingency is not a viable option, the county may want to explore other options for funding post disaster expenditures (i.e., tax anticipation credits).

The insurance industry, also, has a significant role in post disaster redevelopment. Local businesses and residents rely on the funds made available from private insurance companies. Working with private insurance companies to process and fund claims can be a cumbersome and difficult experience.

Homeowners often do not realize they are underinsured and do not have appropriate coverage until a disaster has occurred and it is too late.

Additionally, many residents will not be able to rebuild or relocate within the County without government assistance. The FEMA Individual Assistance program and Small Business Administration loans can provide various forms of assistance, but understanding the process and eligibility requirements can be challenging.

FEDERAL RESOURCES, GRANTS, AND LOANS

Funding for recovery and redevelopment projects are available both before and after a disaster occurs. Regardless of the type or quantity of resources considered for a project, it is important to identify all of the potential resources, programs, and stakeholders that may be applicable for use in the post-disaster planning process. Proactive partnering with these funding organizations will provide Brantley County staff with an understanding of the organization's policies, timelines, funding uses and restrictions, types of aid, and recipient and project eligibility.

Many funding programs may have local match requirements, which can include in-kind services. In certain cases, funding organizations might allow waivers of certain criteria or allow creative financing solutions depending on the type or magnitude of the disaster, so it is recommended to ascertain whether these options exist.

There are numerous sources for governmental and non-governmental disaster relief programs and private donations that can support post disaster redevelopment. For example, **Appendix V** lists available Federal Fiscal Resources.

Brantley County staff should continue to familiarize themselves with and pursue potential funding programs, organizations and requirements. The County should also keep in mind existing staff levels and capabilities and remember that depending on the workload faced following a disaster, extra staff may be needed to help manage grants or loans once received.

COMMERCIAL FINANCING

In addition to the various potential funding sources described above, the County may need to pursue tax anticipation notes, lease/purchase financing, and bond issues to cover all of the disaster costs. These are most often provided through local banks and/or credit unions that have a local stake in the community. Brantley County should consider working with the local banking industry to explore different ways they can work together to further recovery activities following a disaster.

One of the types of assistance that private banks within the County could provide to local businesses following a disaster is the bridge loan program. Bridge loans are short-term loans that can be used for a variety of purposes, but the primary purpose of these loans in a post disaster environment would be to help local businesses recover from the disaster until local businesses could secure a more permanent source of financing.

PRE-ESTABLISHED RECOVERY CONTRACTS

Pre-established contracts are helpful for expediting the goods and services needed for post disaster recovery. These contracts are more readily executed since they have already been reviewed and approved by Brantley County leadership. Although FEMA will reimburse local governments for emergency contracts, reimbursements are typically limited to services provided within the first 72 hours of work. There are cases when sole source contracts are utilized, but there are special requirements that must be adhered to per the Code of Federal Regulations (CFR) Section 13.36.

PRIVATE, NON PROFIT, AND OTHER RESOURCES

Non-profit organizations and private foundations are potential resources for funding and other partnerships. The Trust for Public Land, Habitat for Humanity, and community foundations are examples of project partners.

Public and private colleges or universities can be valuable resources for projects. Depending on the project, timing, and location, these organizations could provide technical assistance, project management, funding, research, and project development.

Following a major disaster, Brantley County may become inundated with donations from private entities and non-profit organizations. The Recovery Finance Section will manage these donations.

Finance Operations

PRE-EVENT AND PREPAREDNESS

The following describes objectives to be addressed by the entities that comprise Recovery Finance Section prior to a disaster. Some of the objectives identified below may be singular actions, while others should be continuously addressed to ensure the county's recovery preparedness.

Understand federal recovery funding and financing resources. The various sources available to facilitate recovery will vary depending on the type and severity of the incident. In the State of Georgia, the Governor must declare a State of Emergency through an Executive Order in order for impacted counties and jurisdictions to be eligible for funding from both the State and Federal governments. Once a State of Emergency has been declared, funding through the Federal Government may become available if a Presidential Disaster Declaration is made for the state and impacted counties and jurisdictions.

Identify recovery partnerships. Non-governmental organizations are key to facilitating individual and community recovery. Based on the needs of the incident and the populations impacted, community recovery partners should be identified to participate in the community recovery planning process – both as a partner to the activated RSFs as well as potentially participating in the Recovery Finance Section. Key partners may also include corporations or businesses actively involved in the community or other "champions" who may have a vested interest in a project or specific recovery activity.

SHORT- AND INTERMEDIATE-TERM RECOVERY

The following short-term recovery objectives must be addressed as quickly as possible after the activation plan and will likely meet pressing unmet needs of county residents and businesses (excluding immediate life-safety and property-protection objectives). In some cases, objectives identified below may describe elements of functional continuity with response operations identified in the County Emergency Operations Plan (EOP). Therefore, the objectives listed below may begin during the response phase and transition into short-term recovery.

Objectives described below will be the continued responsibility of the Recovery Finance Section into long-term recovery and redevelopment, if necessary.

Coordinate with Recovery Support Functions. While incident-specific recovery planning will occur with RSF-2 through RSF-7, the Recovery Finance Section plays a key role in recovery planning by helping set the financial framework and prioritizing funding opportunities both within and among the Functions.

Manage undesignated, unsolicited monetary donations. Unsolicited donations are common after a major disaster. The Recovery Finance Section is responsible for managing these funds.

Prepare a community recovery funding strategy. After identifying objectives and goals for recovery, funding sources should be considered during the process of selecting recovery projects. Sources of funding may include:

- Insurance
- Public Agencies (local, state, federal)
- Non-Profit Organizations
- Private Foundations
- Other organizations or entities

If a disaster declaration is made for the event, federal recovery programs may provide funding for the restoration of certain facilities and infrastructure. As a part of the development of funding strategies for projects, RSF-1 will establish timelines, project milestones, and expectations to ensure projects meet community needs.

LONG-TERM RECOVERY AND REDEVELOPMENT

The following long-term recovery and redevelopment objectives are characterized by operations that may provide sustained temporary measures to bridge the gap into permanent solutions, return life to normal or an improved state, or otherwise support the objectives of the Recovery Committee and RSF-1. Objectives described above will be the continued responsibility of this Recovery Finance Section into long-term recovery and redevelopment, if necessary.

Ensure Implementation of Recovery Plans is consistent with Federal and State Reimbursement Guidelines. As the coordinating entity for recovery planning in Brantley County, the Recovery Finance Section will ensure that incident-specific plans and projects developed by RSF-2 through RSF-7 are consistent with federal and state guidelines and

standards for recovery financial reimbursement. Post-event guidance will vary, depending on the impact of the incident in the community and the geographic extent of the event.

Tracking Finances Between and Among Recovery Support Functions. Funding resources, personnel, and in some cases the material necessary for a community to recover will be limited following an event. One key role of the Recovery Finance Section will be to track finances between and among the RSFs. Projects that use FEMA Public Assistance funding, for example, must adhere to specific program requirements, which means that repair of some facilities may need to wait for funding to become available. The Recovery Finance Section should track costs, funding streams, donations, and time allocated to recovery projects. In-kind donations and volunteer time should also be tracked.

Manage undesignated, unsolicited monetary donations. Unsolicited donations are common after a major disaster. The Recovery Finance Section is responsible for the continued management of these funds.

Monitor long-term funding. Over the long-term, the Recovery Finance Section will be responsible for the oversight of monitoring funding for disaster recovery operations (including, if required, monitoring any contracting support leveraged to manage recovery funding). This includes reviewing reimbursement from eligible activities, tracking projects, ensuring match requirements are met, and monitoring the expenditures for recovery through the RSFs.

Chapter VII: Plan Management and Maintenance

Brantley County has the overall responsibility for emergency planning and coordination of county resources in emergency operations, including recovery. Each department/agency with a designated recovery role is responsible for the development and maintenance of appropriate planning documents addressing responsibilities assigned in this plan including, but not be limited to: Standard Operating Procedures (SOP), implementing procedures, and/or operational guidelines.

Brantley County EMA is responsible for the coordination of pre-disaster DRRP activities. These include developing, coordinating, and maintaining the DRRP. Supporting agencies will assist Brantley County in planning and execution. Coordination with all supporting and other appropriate departments/agencies and organizations will be performed to ensure operational readiness.

The DRRP and supporting documents will be reviewed and updated annually (or as required) to incorporate new directives and changes based on lessons learned from exercises and actual events.

Any department or agency with assigned responsibilities within the DRRP may propose a change to the Plan. Brantley County EMA is responsible for coordinating proposed modifications to the DRRP with Coordinating Agencies, Support Agencies, and other stakeholders. Brantley County EMA will coordinate review and approval for proposed modifications as required.

After coordination has been accomplished, including receipt of the necessary signed approval supporting the final change language, Brantley County will issue an official Notice of Change. The notice will specify the date, number, subject, purpose, background, and action required, and provide the change language on one or more numbered and dated insert pages replacing the modified pages in the DRRP. Once published, the modifications will be considered part of the DRRP for operational purposes pending a formal revision and re-issuance of the entire document.

Appendix I: Acronyms

ADA Americans with Disabilities Act
ATC Applied Technology Council

CAP-SSSE Community Assistance Program – State Support Services Element

CBO Community Based Organization
CDBG Community Development Block Grants

CDL Community Disaster Loan

CERT Community Emergency Response Team

CFR Code of Federal Regulations
COOP Continuity of Operations

DFIRM Digital Flood Insurance Rate Map

DNR Department of Natural Resources; Georgia Department of Natural Resources

DRC Disaster Recovery Center

DRRP Disaster Recovery and Redevelopment Plan
DOL Department of Labor (For DOL NEG, see NEG)

DOT Department of Transportation

EIDL Economic Injury Disaster Loans

EMA Emergency Management Agency; Brantley County Emergency Management Agency

EMPA Emergency Management Program Assistance

EOP Emergency Operations Plan
EPA Environmental Protection Agency
ESA Endangered Species Act
ESF Emergency Support Function

ESG Emergency Support Function
ESG Emergency Shelter Grants

FDRC Federal Disaster Recovery Coordinator FEMA Federal Emergency Management Agency

FHWA Federal Highway Administration
FIRM Flood Insurance Rate Map
FMA Flood Mitigation Assistance
FTA Federal Transit Administration

GEMA Georgia Emergency Management Agency

HMGP Hazard Mitigation Grant Program

HUD Department of Housing and Urban Development

ICS Incident Command System

LDRM Local Disaster Recovery Manager LHMP Local Hazard Mitigation Plan

NDRF National Disaster Recovery Framework

NEG National Emergency Grants
NEPA National Environmental Policy Act
NFIP National Flood Insurance Program
NHPA National Historic Preservation Act
NIMS National Incident Management System

NRCS Natural Resources Conservation Service

NRF National Response Framework

OSHA Occupational Safety and Health Administration

PA Public Assistance PDM Pre-Disaster Mitigation

PNP Private Nonprofit Organization
PWIP Public Works Impact Projects

RPC Recovery Planning Committee RSF Recovery Support Function

RPIO Recovery Public Information Officer

SARA Superfund Amendment and Reauthorization Act

SBA Small Business Administration SCO State Coordinating Office

SDRC State Disaster Recovery Coordinator SOP Standard Operating Procedures SRL Severe Repetitive Loss Grant

VOAD Volunteer Organizations Active in Disasters

Appendix II: Brantley County Hazard Profile

The following risks and hazards are summarized from a risk analysis completed by the Georgia Department of Natural Resources (Georgia DNR) partnered with The Polis Center in 2015 for the County.

	Prol	pability and Vulnerability Scoring Method	lology
		Probability*	
*The probability scor	re addresses	the likelihood of a future major emergency or disa	aster within a specific period of time.
High Probability: One incident likely within a 10 to 35-year period.		Moderate Probability: One incident likely within a 35 to 75-year period.	Low Probability: One incident likely within a 75 to 100-year period.
		Vulnerability**	
-		entage of population or regional assets likely to be	
High Vulnerability: More tha affected.	an 10%	Moderate Vulnerability: 1-10% affected.	Low Vulnerability: Less than 1% affected.
Hazard: Coastal Storms/Hurric	anes		
Summary		m systems are characterized by heavy rains, gal Coastal storms can cause increases in tidal eleva	
Impacts	Impacts of coastal storms and hurricanes vary by the magnitude and severity of the recorded storm. At the low end of the impact scale is a small tropical storm with the potential for wind damage to trees. A more dangerous Category 5 storm could result in loss of business, possible injuries and loss of human life, costly expense to government for recovery, environmental damage, as well as equipment and building damage.		
Location of Hazard	All structure	s and facilities within Brantley County are vulnera	able to being damaged by a coastal storm.
Previous Occurrences of the Hazard within Brantley County	In 2005, Tropical Storm Tammy resulted in more than \$198,000,000 in damages; 400 miles of roads were closed and 264 homes were damaged and/or destroyed.		
Community's Probability of a Future Event*	Moderate – High.		
Community's Vulnerability to a Future Hazard Event**	High. Existing buildings in the coastal storm hazard area (assuming 100% damage) may number 39,084 residential, commercial, agricultural, and nonprofit buildings, as well as 42 critical facilities.		
Hazard: Drought			
Summary		result of lack of rain over an extended period of wildfires, and poor growing conditions for crops	
Impacts	value of \$5,	agriculture/forestry land has the potential to impa 341,000. The population of Brantley County woul extreme as to affect water supply or inhibit agricu	d also suffer if drought conditions were to
Location of Hazard	All of Brantle	ey County could be affected by droughts.	
Previous Occurrences of the Hazard within Brantley County		United States Department of Agriculture issued a ditions beginning in January 2002.	an Emergency Disaster Declaration based on
Community's Probability of a Future Event*	Moderate - given year.	High. All jurisdictions in Brantley County can exp	pect a drought frequency of 8.33 % in any
Community's Vulnerability to a Future Hazard Event**	High. 100%	of agricultural structures will be affected.	
Hazard: Extreme Heat			
Summary		heat kills by taxing the human body beyond its al ified by temperatures that hover 10 degrees or m year.	
Impacts		at is a direct threat to income as it can also lead to most vulnerable are the elderly and low-income	
	Countywide		

Previous Occurrences of the Hazard within Brantley County	An intense heat wave in 2006 began August 1 st and lasted through the 5 th . Heat advisories and excessive heat warnings were issued throughout this period. During the peak afternoon hours, heat indexes across the region averaged between 105 and 115 degrees.
Community's Probability of a Future Event*	Moderate. An extreme heat event has a 10% chance of occurring each year. However, only six events of extreme heat have been recorded since the fifties with one fatality counted.
Community's Vulnerability to a Future Hazard Event**	High. 50% of people in Brantley County are at risk to suffering from extreme heat conditions.
Hazard: Flooding	
Summary	Flooding occurs during prolonged rainfall or intense rainfall over a short period of time; rivers overflow the banks; severe thunderstorms bring heavy rain the spring and summer; coastal storms and hurricanes are a constant threat to coastal areas in the summer and fall months. Brantley County is vulnerable to both sea and riverine flooding. Overflowing of the Satilla River is a common contributor to property damages and loss.
Impacts	Damages to property. With flooding, Emergency Services personnel cannot reach residents on the roads. An estimate of potential losses is 19,597 structures at a value of \$413,731,373.
Location of Hazard	Specific flood zones. Along the banks of the Satilla River.
	According to research done by the Brantley County Joint Hazard Mitigation Planning Committee flooding has occurred many times in the past 200 years.
Previous Occurrences of the Hazard within Brantley County	 During Tropical Storm Tammy in October 2005, the cities and county suffered much road damage, 400 miles of roads were closed and 264 homes were damaged or destroyed. Estimated damages from this event totaled more than \$198,000,000. Flooding in April 2009 left 275 homes eligible for Individual Assistance (IA) from the federal government.
Community's Probability of a Future Event*	High. Brantley County can expect a flood event frequency of 15% in any given year.
Community's Vulnerability to a Future Hazard Event**	Moderate - High. 100% of structures and people in Brantley County will be affected. 58% of structures and people in Nahunta, GA will be affected. 14% of structures and 1% of people in Hoboken, GA will be affected.
Hazard: Hailstorms	
Summary	Hailstorms occur when hail is formed during thunderstorms in extremely cold temperatures in the atmosphere.
Impacts	Hailstones are known to cause damage to homes and cars and can be deadly to livestock and people.
Location of Hazard	Countywide
Previous Occurrences of the Hazard within Brantley County	Of the 26 recorded hailstorms in the 59 year recorded storm history, 30 events occurred in the past ten years which is a major concern.
Community's Probability of a Future Event*	High. Brantley can expect a hailstorm frequency of 58.33 % in any given year.
Community's Vulnerability to a Future Hazard Event**	High. 100% of Brantley County is vulnerable to severe hailstorms.
Hazard: Winter Storms	
Summary	Winter storms bring freezing temperatures, precipitation in the form of ice or sleet, high winds, or lightening. A primary concern is the potential for power outages that can knock out power and heat for several days and heavy snowfall that has the potential to immobilize an entire region.
Impacts	Winter storms can lead to an accumulation of ice and devastation to trees and power lines. Roadways become hazardous making transportation difficult which can make it difficult for Emergency Services personnel to reach people in an emergency. Lightening can create spontaneous fires, power outages, and deaths.
Location of Hazard	Countywide. Brantley County acknowledges that vulnerable populations, defined as non-English speaking persons or elderly persons who may require special medical care, are at a higher risk than the rest of the population. The vulnerable populations in Brantley County make up 25% of the population and are considered very low income. They reside in the Burton Street Housing Project in Nahunta, the Satilla Pines area of Nahunta, the residents of Bayview Nursing home, persons living in Bohannon's Trailer Park, Paradise Park, and Satilla Estates.

Previous Occurrences of the Hazard within Brantley County	In March 1993 a storm that is commonly referred to as the Storm of the Century swept through the County causing considerable damage. The County suffered from the loss of tobacco beds and blueberry crops and power was out for a week.
Community's Probability of a Future Event*	High.
Community's Vulnerability to a Future Hazard Event**	High. A severe storm could affect 25% of the population in the County.

Hazard: Tornado/Windstorms		
Summary	A tornado is a violently rotating column of air extending from a thunderstorm to the ground. The most violent tornadoes are capable of tremendous destruction with wind speeds of 250 miles per hour or more.	
Impacts	Tornadoes can create damage paths 1-mile-wide and 50-miles-long. The impacts of the potential hazard range from light environmental damages to loss of human life and costly property damages.	
Location of Hazard	Countywide	
Previous Occurrences of the Hazard within Brantley County	 An EF2 tornado 1/13/1963 caused \$25,000 in property damage countywide. An EF1 tornado on 4/13/1979 had \$25,000 in property damage countywide. An F-1 tornado on 10/11/1990 had \$250,000 in property damage countywide. An F-0 tornado on 12/124/2002 had no property damage listed. An F-0 tornado on 6/21/2004 had no property damage listed in Hoboken. 	
Community's Probability of a Future Event*	Low - Moderate. Brantley County Brantley County has suffered major damage by seven tornadoes in the last 60 years. However, the probability of a thunderstorm is High with a frequency chance of greater than 100% in any given year.	
Community's Vulnerability to a Future Hazard Event**	High. 100% of Brantley County is vulnerable to windstorms, thunderstorms, and tornadoes.	
Hazard: Wildfire		
Summary	Uncontrollable fire spreading through vegetative fuels, exposing and possibly consuming structures. Wildfires often begin unnoticed and spread quickly and are usually signaled by dense smoke that fills the area for miles.	
Impacts	Wildfires are particularly dangerous in Brantley County because much of the County is forestland, a mass contributor to the local economy. Wildfire not only threatens the structures within the county, critical facilities included, but also the health and safety of county residents as well as the workforce.	
Location of Hazard	All areas of Brantley County can be negatively impacted by wildfire.	
Previous Occurrences of the Hazard within Brantley County	Brantley County has a history of wildfires with more than 1,541 wildfire events in the past sixteen years.	
Community's Probability of a Future Event*	High. There is an average of 72 fires per year in Brantley County according to Georgia Forestry.	
Community's Vulnerability to a Future Hazard Event**	High. 100% of Brantley County assets are vulnerable to fire potentially impacting 39,084 structures at an estimated dollar value of \$705,154,834.	

Appendix III: Disaster Recovery Centers

Purpose

This guide was developed with the cooperation of local, state, federal, and non-profit partners. It is provided as a reference to assist in the development of one or more resource centers known as local Disaster Recovery Centers (DRCs). This guide may be used as a tool for decision makers when establishing a DRC. This guide may also be incorporated into disaster recovery planning activities such as exercises, drills, and training.

For consistency and clarity, this guide is designed to reflect five functions of the National Incident Management System (NIMS) and Incident Command System (ICS). They are:

- Command
- Planning
- Operations
- Logistics
- Finance/Administration.

This is a systems approach that provides common terminology, unity of command, and integrated communications. This guide is structured into function-specific checklists for DRC activities.

DRC Overview

DESCRIPTION

The DRC is normally staffed and supported by local, state, and federal agencies, as well as non-profit and voluntary organizations. The DRC provides a single facility at which individuals, families, and businesses can access available disaster assistance programs and services.

DRCs have proven to significantly contribute to a streamlined recovery process and have been field-tested in numerous disasters and emergency events.

MISSION

To assist communities by providing a centralized location for services and resource referrals for unmet needs following a disaster or significant emergency.

DRC Participation

INTRODUCTION

An effective DRC requires the coordination, cooperation, and participation of local, state, and federal agencies, as well as non-profit and voluntary organizations. Although private vendors can be beneficial to a community's recovery, vendor participation should be conducted outside of the DRC.

LOCAL GOVERNMENT

Local government officials are responsible for assessing the need for and the establishment of a DRC. Implementation of a DRC should be in coordination with the Georgia Emergency Management Agency (GEMA). The local government

is also responsible for coordinating the participation of local government agencies, volunteers, community-based (CBOs) and private nonprofit (PNPs) organizations.

STATE AGENCIES

GEMA is responsible for coordinating the participation of state and federal agencies in a DRC and providing a GEMA Liaison. In cooperation with local government, GEMA will work with the local government to identify the appropriate number and location(s) of DRCs to be established based on disaster-specific criteria.

FEDERAL AGENCIES

GEMA will also coordinate the participation of any federal agency at a DRC. Examples of federal agency participation may include the Federal Emergency Management Agency (FEMA), U.S. Small Business Administration (SBA), etc.

PNPS, CBOS, AND VOLUNTEER ORGANIZATIONS

PNPs, CBOs, and Voluntary Organizations provide a myriad of services to individuals and families and often work together to help address the unmet needs of disaster survivors. The benefit of co-locating these organizations with governmental agencies is to provide individuals and families with as many resources as possible in a centralized location.

Operational Roles and Responsibilities

MANAGER

The DRC Manager is appointed by GEMA and is responsible for the implementation of the day-to-day operations of management, planning, operations, logistics, and finance/administration.

In the event of multiple DRCs, the DRC Managers may periodically consult with each other.

GEMA LIAISON

The GEMA Liaison is appointed by GEMA and will work in partnership with the DRC Manager to help make the DRC successful. Duties may include:

- Coordinating and making recommendations regarding the layout of the DRC and where state and federal agencies will be stationed.
- Identifying and coordinating with the DRC Manager to ensure the appropriate number of outlets and/or
 extension cords, telephone/fax lines, copy machines, printers, internet access to accommodate program
 providers are set up.
- Identifying and coordinating with the DRC Manager to ensure there are signs for State and Federal Agency participant's stations.
- Coordinating and making recommendations to ensure adequate signage is placed outside the DRC to easily identify the center for disaster survivors.
- Coordinates with the DRC Manager to ensure adequate notifications and announcements have been made to the public announcing the DRC opening.
- Coordinates with the DRC Manager to obtain daily intake client counts. Pre-identifies with the DRC Manager if they plan to prepare their counts by households or individuals.
- Communicate state agency participation to DRC Manager.
- Communicates state agency daily counts to DRC Manager.
- Coordinates with the DRC Manager a briefing and debriefing for DRC participants.

- Participates in After Action activities.
- Communicates any needs to GEMA.
- Assisting the County Administrator and/or City Manager with "Letters of Appreciation" for all DRC participants.

Operating Principles

DRC PRINCIPLES

The DRC Manager, the GEMA Liaison, and DRC supporting agencies shall strive to operate each DRC in accordance with the following principles:

- Mission-Focused: The day-to-day operations will be consistent with the DRC mission.
- Scalability: Develop DRCs that can rapidly and effectively size up or down to meet requirements of the local community.
- Standardization: DRCs will be consistently structured and operated throughout the state.
- Accountability: DRCs receiving federal and/or state funding may be subject to audit.
- **Interoperability:** Technological systems and tools must be able to operate on different platforms by different agencies represented in the DRC.

Command

GENERAL ACTIVITIES

The Command functional activities provide for overall guidance, decision-making, and supervision of DRC operations. Command functional activities ensure that all operations are in accordance with the DRC mission. Functional activities to be considered:

- Conducting regular meetings.
- Conducting change of shift briefings as necessary.
- Ensuring media coordinator participates in all phases of DRC operations to ensure the public is kept informed.
- Coordinating DRC closure information with media coordinator as soon as DRC closure date is known.

STAFFING

Functional activities to be considered:

- Ensuring representation of appropriate agencies. Providing adequate training of specific duties to DRC participants, such as intake staff.
- Providing multi-lingual capabilities, as necessary.
- Ensuring adequate staffing of main telephone and reception, if applicable at the DRC.

HEALTH AND SAFETY

- Ensuring sufficient number of DRC participants are trained in CPR and first aid.
- Ensuring first aid kits and fire extinguishers are on-site.
- Ensuring the facility has a completed fire inspection certification and site safety plan on record.
- Ensuring that Worker's Compensation information is provided to DRC participants.
- Assessing facility for any potential safety hazards and available emergency exits.

Ensuring availability of crisis counseling and/or stress debriefing for DRC participants as needed.

SECURITY

Functional activities to be considered:

- Providing a safe environment for clients and DRC participants during normal operations and after hours by coordinating security operations with local law enforcement.
- Providing locking mechanisms for doors, computer systems, files, etc.

MEDIA

Functional activities to be considered:

- Facilitating public awareness of the opening and closing of the DRC.
- Ensuring responses to press inquiries are coordinated in accordance with media procedures.
- Facilitating DRC visits of elected officials and the press.
- Regularly evaluating public announcements and media releases.
- Including local, state, and federal government public information representatives in appropriate internal briefings.
- Coordinating with DRC Manager to identify any public information issues or media needs.
- Coordinating DRC closure information with DRC Manager as soon as DRC closure date is known.

Planning

GENERAL ACTIVITIES

The activities of the Planning function are performed by the local government and GEMA. This includes initial planning, hours, location, etc. The DRC Manager will facilitate these plans and in coordination with the GEMA Liaison, keep all DRC participants updated.

DEACTIVATION

Functional activities to be considered:

- Returning all local supplies, furniture, equipment, etc. to appropriate agencies.
- Ensuring facility cleanup.
- Ensuring facility owner is satisfied with condition of facility post-DRC operation through written agreement.

OPERATIONAL REVIEW

- Planning and facilitating final debriefing session with all DRC participants, including a review of operational pros and cons.
- The DRC Manager and the GEMA Liaison will coordinate to determine the need for stress debriefing for DRC participants.
- Facilitating stress debriefing with local mental health officials, if necessary.
- Preparing and distributing a report to all participating agencies and organizations. The report should document successful operational procedures and any identified issues that require resolution before a future DRC operation.

Operations

GENERAL ACTIVITIES

The DRC Manager, the GEMA Liaison, and all DRC participants are responsible for the day-to-day operational activities of providing information and referrals to clients affected by a disaster.

OUTREACH

Functional activities to be considered:

- Establishing and staffing an Intake/Reception Desk to assist incoming clients with resource information.
- Distributing and collecting an Intake Survey Form developed by local government specific to the disaster.
- Distributing local jurisdiction agency information/handouts through the Intake/ Reception Desk.
- Maintaining local, geographic maps depicting disaster impact area.
- Compiling and analyzing visitor intake information as outreach tool to identify target areas for additional outreach activities.
- Outreaching to impacted communities to communicate details of the DRC.

CLIENT APPOINTMENT SYSTEM

After any disaster, there is always the potential for DRC operations to become overwhelmed by the numbers of potential clients. This is especially true during the initial days of the operation. Consideration should be given to establishing a client appointment system to provide the orderly and timely use of DRC resources. In past operations, an appointment system has been successfully implemented to run concurrently with normal DRC operations.

DATA COLLECTION

- Compiling DRC service statistics in cooperation with the GEMA Liaison and program providers (i.e., how many people served, what programs were provided, etc.).
- Analyzing daily DRC statistics to assist DRC Manager and GEMA in decision-making and advance planning.
- Using the following forms that may be modified for specific DRC needs. These examples contain the elements that have been found useful for data collection purposes:
 - Client Sign-in Sheet (Attachment A). This form to be used at the reception area; information to be used for client triage and incorporated into the Daily Client Summary.
 - Triage: Client Routing Form (Attachment B). This form is completed by the registrar to route the clients to appropriate DRC participants. Each DRC participant may suggest additional stations.
 - Daily Client Summary (Attachment C). This form assists in determining trends in client flow, hours of operation and necessary schedule changes. The information for this form is obtained from the Client Sign-in Sheet.
 - Station Tally (Attachment D). This form is used by DRC participants to track the number of clients interviewed and served. This information is incorporated into the Station Tally Summary.
 - Weekly Station Summary (Attachment E). This form assists in determining trends in client flow.
 The information for this form is obtained from the Station Tally forms.
 - Client Damage Survey (Attachment F). This form is a sample and can be revised specific to the event. It may be used to glean information from clients visiting the DRC to identify potential unmet needs. If the client agrees this information can be shared with long term recovery committees to address unmet needs once the DRC closes.

EXIT INTERVIEW

An Exit Interview Form should be developed for distribution to clients. The information may be used to identify specific target areas, systems improvements, etc. The data collected may be used for future planning.

Exit interviews may be conducted to ensure that each DRC client has received necessary and appropriate information and referrals. The Client Routing Form (Attachment B) can be used as a basis for this interview. The interview is designed to capture the client's satisfaction of the information provided, including referrals.

FACILITY EVALUATION

Each DRC participant is encouraged to provide a list of any identified facility changes that might improve their customer service capabilities in the future. The DRC Manager will utilize this information for future planning purposes.

Logistics

GENERAL ACTIVITIES

The activities of the Logistics function include the coordination of facilities, services, equipment and supplies in support of the DRC operations. Logistics processes service requests from the DRC Manager, GEMA Liaison, and DRC participants.

SITE SELECTION

Considerations should include (see Attachment G for sample DRC floor plan):

- Compatibility with the Office of Safety and Health Assessment (OSHA) and the Americans with Disabilities Act (ADA) requirements including facility size.
- In close proximity to individuals and families affected by the disaster.
- Convenient access to public transportation (e.g., highways, main thoroughfares, mass transit).
- Secured, lighted parking areas and walkways adequate for number of DRC participants and clients.
- In close proximity to available food services (e.g., restaurant, coffee shop).
- Adequate office space for processing applicants and confidential discussions with clients and DRC participants. (See Attachment G for formula for estimating square footage.)
- Sufficient number of telephone and data lines.
- Appropriate lighting, heating, ventilation, electrical, plumbing capabilities and restrooms.
- Availability of adequate janitorial and waste disposal services.

FACILITY EQUIPMENT/SUPPLIES

Considerations should include:

- Access keys for DRC Manager.
- Telephone lines and computer printer(s) and paper.
- One telephone per voice line and backup communication system as necessary.
- Display area/desk for informational pamphlets, brochures, etc.
- One table or desk and at least two chairs per DRC station.
- Additional chairs for client waiting area.
- Two computers with Internet access (one for use by DRC participants and one for client access).
- Photocopier (high speed copier with collating and stapling capabilities).
- Emergency equipment (e.g., fire extinguishers, first aid kits).
- Local public telephone directories.

Janitorial and office supplies.

IDENTIFICATION AND SIGNS

Considerations should include:

- Agency identification badges worn by all DRC participants.
- DRC signage should be posted for easy identification from public roads.
- Permits necessary for legally posting DRC location.
- Multi-lingual DRC signs.
- Directions to the DRC from public routes.
- Direction of traffic flow within the DRC.
- Posting operational hours and changes, when necessary.

INTERNAL COMMUNICATIONS

Functional activities to be considered:

- Developing and distributing the following telephone directories:
- Internal DRC participants
- Emergency numbers for law, fire, ambulance, medical assistance, etc.
- Information technology support.
- Ensuring DRC participants are provided internal communication capabilities such as computer networking, messaging system, telephone transferring, etc.

Finance/Administration

GENERAL ACTIVITIES

The Finance/Administration function includes tracking, analyzing and maintaining records of all financial and cost-accounting data of the DRC.

Accordingly, Finance/Administration should ensure that all cost data is documented and maintained in accordance with local, state and federal requirements and general accounting principles.

ACCOUNTING

Functional activities to be considered:

- Tracking facility costs, such as furniture, janitorial and maintenance services, operational expenses, wages/benefits, supplies, and equipment.
- Providing regular financial status reports to the DRC Manager and coordinate eligible reimbursement with GEMA.

ADMINISTRATION

- Maintaining time records for all staff or volunteers
- Maintaining accurate records of all DRC expenses.
- Maintaining any significant historical data of the DRC operations such as staff injuries, media events, etc.

Attachment A – Client Sign-In Sheet

	Date
Disaster Recovery Center	
Client Sign-In Sheet (Please Print)	Page of

	Name	Address	Phone #	Time
1				
2				
3				
4				
5				
6				
7				
8				
9				
10				
11				
12				

Attachment B – Triage: Client Routing Form					
Disaster Recovery Center Client Routing Form					
Client Name:	Date:				

Station Number	DRC Organization	This station is recommended	Visited ✓	Provided Information	Recommended Referral (Explain)	Follow-up Required ✓

You may visit DRC stations other than those recommended.
Please return this form to the receptionist before exiting the DRC.

Attachment C – Client Count Summary

Disaster Recovery Center

Disaster Rec	covery Cente	r				
Day of Operation	Date	Day	(Time Span Increment)	(Time Span Increment)	(Time Span Increment)	Daily Total

ATTACHEMENT D – Station Tally

Disaster Recovery Center Station Number:		Page of
DRC Organization:	-	
Date	Clients Served (tally mark)	Daily Total

ATTACHMENT E – WEEKLY STATION SUMMARY

	Week of:
Disaster Recovery Center	Page of

Station Number	DRC Organization	Mon	Tues	Wed	Thurs	Fri	Sat	Sun	Weekly Total
									1 0 00.1

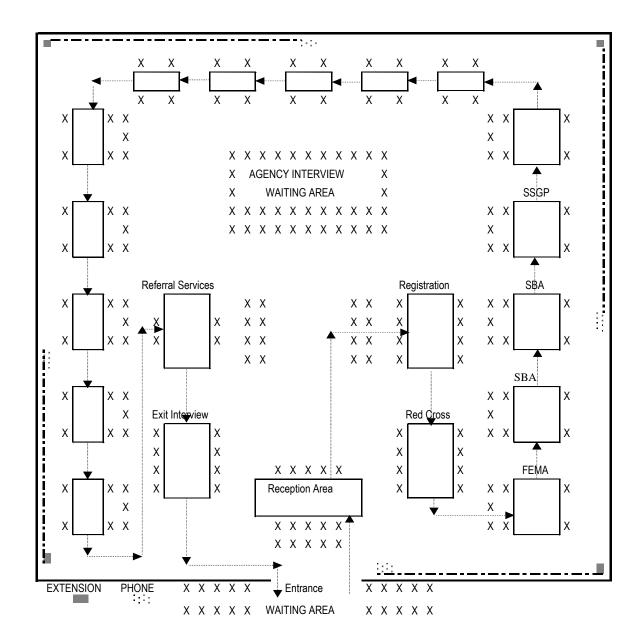
ATTACHMENT F - CLIENT DAMAGE SURVEY

Client Damage Survey
(This is not an application for assistance. The purpose of this document is to gather damage information in order to assess the level of assistance.)

Name:	
Name: Damaged Home Address:	Temporary Mailing Address:
Contact Numbers: ()	()
Please specify: ☐ Homeowner ☐ Renter ☐ Primary Residence ☐ Rental Property ☐ If this is your secondary residence, is the property ☐ Primary Residence ☐ Rental Property ☐ Primary Residence ☐ Renter ☐ Renter ☐ Primary Residence ☐ Renter ☐ Renter ☐ Primary Residence ☐ Renter	
Pre-Disaster Estimated Home Value: \$	
Briefly Describe Damage (such as, comple	etely destroyed, smoke damage, inaccessible, vehicle loss, etc.):
Insurance Coverage: (such as, Homeowne Was the property insured? Type of coverage? Amount of coverage? Does your policy include Additional Living Ex	If yes, please answer the following:
Please answer the following:	
 Was the property used as a home b Are you unemployed or have you lost lf yes, please explain: 	usiness? ☐ Yes ☐ No st your income as a result of this disaster? ☐ Yes ☐ No
 Have you been able to obtain copies certificates, driver's license, vehicle 	s of vital records that may have been destroyed? (i.e., birth registrations, etc.)
What is your greatest concern(s) at	this time?
If applicable, would you like to be co Recovery Efforts? □ Yes □ No	ontacted by non-profit agencies that may assist with Long Term

ATTACHMENT G - SAMPLE FLOOR PLAN

The diagram below represents floor space of approximately 5,000 square feet (ft²). Blank tables are for additional services.



Formula for estimating square footage:

150 ft² for each DRC participant PLUS 50 ft² for each client that could be in the DRC at a given time.

Example: A center to accommodate 10 DRC participants and 30 clients at any given time would require a minimum of 3,000 ft²: (150 ft² x 10 DRC participants) + (50 ft² x 30 clients).

NOTE: DRCs may require more or less square footage based on the size and magnitude of the event. Partitions of some type may be necessary if one table is used to interview more than one client.

Appendix IV: Model Pre-Event Recovery Ordinance

One action a community can take to move toward better management of disaster mitigation, preparedness, response, and recovery is the adoption of an ordinance before or after a damaging event to serve as either a forerunner or supplement to a full-blown recovery plan. The Model Recovery Ordinance below outlines a foundation on which a community can organize to efficiently manage short- and long-term recovery, preferably in advance of a declared disaster, as well as after.

Purposes. The Model Recovery Ordinance focuses on actions found necessary to facilitate recovery, provides a structured format for capturing essential recovery requirements, and offers prototypical language adaptable to unique local circumstances. The concept reflects some essential elements.

Among other things, the recovery ordinance should:

- 1. <u>Be adopted by local governing body action, if possible, before a disaster happens,</u> as well as periodically updated and amended, as needed
- 2. <u>Authorize establishment and maintenance of a local recovery management organization,</u> coordinated closely with the local emergency management organization
- 3. <u>Direct the preparation of a pre-event short- and long-term recovery plan</u> in concert with the local emergency management organization and community stakeholder organizations
- 4. <u>Establish emergency powers by which the local government staff can take extraordinary</u> <u>action to protect public health, safety, and welfare during post-disaster recovery</u>
- 5. <u>Identify methods for local government to take cooperative action</u> with other entities to assure full access to all external financing resources as well as to facilitate recovery
- 6. Specify the means for consulting with and assisting citizens, businesses, and community organizations during recovery planning and implementation

Form of Government. For ease of use, the Model Recovery Ordinance is written to reflect a Commission-Manager form of government used by many counties. In this form, executive as well as policy-making authority resides with an elected governing body, such as a county board of commissioners, and administrative powers are delegated to staff through a county manager.

Recovery Management Emphasis. The Model Recovery Ordinance emphasizes a recovery management process operated in conjunction with administrative powers of local government under the policy-making and/or executive powers of the governing body. It acknowledges the distinction between the vast bulk of more routine administrative actions reflected in short-term recovery provisions and the policy process more common to long-term recovery, directed through formal action by the governing body, and often marked by public hearings and controversy.

Model Recovery Ordinance Language

An ordinance establishing a recovery organization, authorizing preparation of a recovery plan, and granting emergency powers for staff actions which can ensure timely and expeditious post-disaster recovery for Brantley County, by creating new County Chapter ______ Section

WHEREAS, the County is vulnerable to various natural hazards such as hurricanes, flooding, landslides, wildfires, and severe storms causing substantial loss of life and property resulting in declared local, State, or federal level disasters:

WHEREAS, the County is authorized under state law to declare a state of local emergency and take actions necessary to ensure the public safety and well-being of its residents, visitors, business community, and property during and after such disasters;

WHEREAS, it is essential to the well-being of the County after disasters to expedite recovery, mitigate hazardous conditions threatening public safety, and improve the community;

WHEREAS, disaster recovery can be facilitated by establishment of an ongoing Recovery Committee within the County government to plan, coordinate, and expedite recovery activities;

WHEREAS, preparation of a pre-event Recovery and Redevelopment Plan can help the County organize to expedite recovery in advance of a declared disaster and to mitigate hazardous conditions before and after such a disaster;

WHEREAS, post-disaster recovery can be facilitated by adoption of a pre-event ordinance authorizing certain extraordinary staff actions to be taken to expedite implementation of recovery;

WHEREAS, it is mutually beneficial to identify in advance of a declared disaster the necessity to establish and maintain cooperative relationships with other local, regional, State, and federal governmental agencies in order to facilitate post-disaster recovery;

WHEREAS, it is informative, productive, and necessary to consult with representatives of business, industry, citizens, and community stakeholder organizations regarding the most suitable and helpful means to facilitate post-disaster recovery;

The Brantley County Board of Commissioners does hereby ordain:

Section

- **1. Authority.** This ordinance is adopted by the Brantley County Board of Commissioners acting under authority of the law of the State of Georgia and all applicable federal laws and regulations.
- 2. Purposes. It is the intent of the Brantley County Board of Commissioners under this chapter to:

- a. Authorize, in advance of a disaster, the establishment and maintenance of an ongoing Recovery Management Organization within the County to plan, prepare for, direct, and coordinate orderly and expeditious post-disaster recovery;
- b. Direct, in advance of a declared disaster, the preparation of a pre-event Recovery Plan for short-term and long-term post-disaster recovery, to be adopted by the Brantley County Board of Commissioners and amended periodically, as necessary;
- c. Establish, in advance of a disaster, powers to be implemented upon declaration of a local emergency by which staff of building, planning, public works, and other departments can take extraordinary action to reasonably assure safe and healthy post- disaster recovery;
- d. Identify methods by which the Brantley County Board of Commissioners may take cooperative action with other governmental entities to facilitate recovery;
- e. Specify means by which the County may consult with and assist citizens, businesses and community organizations during the planning and implementation of recovery procedures.
- **3. Definitions.** As used in this ordinance, the following definitions shall apply:
 - **3.1 Development Moratorium** shall mean a temporary hold, for a defined period of time, on the issuance of building permits, approval of land-use applications or other permits and entitlements related to the use, development, and occupancy of private property in the interests of protection of life and property.
 - **3.2 Director** shall mean the Director of the Recovery Committee or an authorized representative.
 - **3.3 Disaster** shall mean a locally declared emergency also proclaimed as a state of emergency by the Governor of the State and declared a disaster by the President of the United States.
 - **3.4 Emergency** shall mean a local emergency, which has been declared by the Brantley County Board of Commissioners for a specific disaster and has not been terminated.
 - 3.5 Flood Insurance Rate Map (FIRM) shall mean an official map of a community on which the Federal Insurance Administrator has delineated both the special hazard areas and the risk premium zones applicable to the community. A FIRM that has been made available digitally is called a Digital Flood Insurance Rate Map (DFIRM).
 - **3.6 Hazard Mitigation Grant Program**. A program for assistance to federal, state, and local agencies whereby a grant is provided by FEMA as an incentive for implementing mutually desired mitigation programs, as authorized by the Stafford Act and related federal regulations, plans, and policies.

- **3.7 Historic Building or Structure** shall mean any building or structure included on the national, state, or municipal register of historic places, and structures having historic significance within a recognized historic district.
- **3.8 Individual Assistance Program.** A program for providing small grants to individuals and households affected by a disaster to offset loss of equipment, damage to homes, or the cost of relocation to another home, as authorized under the Stafford Act and related federal regulations.
- **3.9 In-Kind** shall mean the same as the prior building or structure in size, height and shape, type of construction, number of units, general location, and appearance.
- **3.10** Interim Recovery Strategy shall mean a post-disaster strategic program identifying major recovery initiatives and critical action priorities either in the Recovery Plan or necessitated by specific post-disaster conditions.
- **3.11** Local Hazard Mitigation Plan. A plan prepared for governing board adoption and FEMA approval, which, among other things, assesses the type, location, and extent of natural hazards affecting the City; describes vulnerability of people, structures, and infrastructure facilities to such hazards and estimates potential losses, and includes a mitigation strategy that provides the City's blueprint for reducing potential losses identified.
- **3.12 Multi-Agency Hazard Mitigation Team.** A team of representatives from FEMA, other federal agencies, state emergency management agencies, and related state and local agencies, formed to identify, evaluate, and report on post-disaster mitigation needs.
- **3.13 Natural Hazards/ Safety Element [or equivalent]** shall mean an element of the comprehensive plan that addresses protection of the community from unreasonable risks associated with earthquakes, landslides, flooding, wildland fires, wind, coastal erosion, and other natural, technological, and human-caused hazards.
- **3.14 Public Assistance Program**. A program for providing reimbursement to federal, state, and local agencies and non-profit organizations for repair and replacement of facilities lost or damaged in a disaster, as authorized under the Stafford Act and related federal regulations, plans, and policies.
- **3.15** Redevelopment shall mean the rebuilding or replacement of permanent residential, commercial, or industrial facilities damaged or destroyed in a major disaster, as well as construction of large-scale public or private infrastructure, addition of community improvements, and/or restoration of a healthy economy.

- **3.16** Recovery shall mean the restoration of housing, transportation, public services, and/or economic activity to levels equal to or better than their pre-disaster states through a series of short-term, intermediate, and long-term strategies and actions.
- **3.17 Recovery Management Organization** shall mean an interdepartmental organization that coordinates city staff actions in planning and implementing disaster recovery and reconstruction functions.
- **3.18** Recovery Plan shall mean a pre- or post-disaster plan for recovery, comprising policies, plans, implementation actions, and designated responsibilities related to expeditious and orderly post-disaster recovery and redevelopment, as well as long-term mitigation.
- **3.19 "Stafford Act"** shall mean the Robert T. Stafford Disaster Relief and Emergency Assistance Act (Public Law 93-288, as amended).
- **4. Recovery Management Organization.** There is hereby created the Recovery Management Organization [or equivalent] for the purpose of planning, organizing, coordinating, and implementing pre-event and post-disaster disaster recovery actions.
 - In a big-city environment, presence and availability of the Mayor or a Deputy Mayor may be important from a leadership standpoint, even though recovery in many instances is largely a staff-driven process with the City Manager as the primary coordinator. Either way, the intent of the following language is to assure an ongoing communications connection between staff and the City Council.
 - **4.1 Powers and Duties.** The Recovery Management Organization shall have such powers as needed to carry out the purposes, provisions, and procedures of this chapter.
 - **4.2 Officers and Members.** The Recovery Management Organization shall be comprised of the following officers and members:
 - a. The County Manager who shall be Director;
 - b. The County Attorney [or equivalent] who shall be Legal Adviser;
 - c. Other members include [list titles or functions, such as chief building official, city engineer, director of community development or planning, fire chief, emergency management or disaster preparedness coordinator, general services director, historic preservation director, police chief, director of public works, director of utilities, floodplain manager, hazard mitigation specialist], and representatives from such other departments as deemed necessary by the Director for effective operations;
 - **4.3 Relation to Emergency Management Organization.** The Recovery Management Organization shall include all members of the Emergency Management Organization [or equivalent] as follows: [list titles, such as emergency management coordinator, fire chief, police chief, etc.]

- **4.4 Operations and Meetings.** The Director shall be responsible for overseeing Recovery Management Organization operations and for calling meetings, as needed. After a declaration of an emergency, and for the duration of the emergency period, the Recovery Management Organization shall meet daily, or as frequently as determined by the Director.
- **4.5 Succession.** In the absence of the Director, the Deputy Director shall serve as Acting Director and shall be empowered to carry out the duties and responsibilities of the Director. The Director shall name a succession of department managers to carry on the duties of the Director and Deputy Director, and to serve as Acting Director in the event of the unavailability of the Director and Deputy Director.
- **4.6 Organization.** The Recovery Management Organization may create such standing or ad hoc committees as determined necessary by the Director.
- **5. Recovery Plan.** The Recovery Management Organization shall prepare a Recovery Plan addressing pre-event and post-disaster recovery policies, strategies, and actions; if possible, the Recovery Plan shall be adopted by the City Council [or equivalent] before a disaster, and amended after a disaster, as needed.
 - 5.1 Plan Content. The Pre-Disaster Recovery Plan shall be composed of pre- and post-event policies, strategies, and actions needed to facilitate post-disaster recovery. The Recovery Plan will designate lead and back-up departmental action responsibilities to facilitate expeditious post-disaster recovery as well as hazard mitigation actions. The Recovery Plan shall address short-term and long-term recovery subjects, including but not limited to: business resumption, damage assessment, demolitions, debris removal, expedited repair permitting, hazards evaluation and mitigation, historical buildings, moratorium procedures, nonconforming buildings and uses, rebuilding plans, restoration of infrastructure, temporary and replacement housing, and such other subjects as may be appropriate to expeditious and wise recovery. To the extent possible, the Pre-Disaster Recovery Plan should reflect a holistic approach (where everyone in the Recovery Management Organization team is working toward common objectives, and roles are defined within a general consensus regarding those roles); include language about constructing a mutually agreed-upon vision of community resilience; and also include language regarding local perspectives on sustainability and climate adaptation.
 - 5.2 Coordination with Other Organizations. The Recovery Plan shall identify relationships of planned recovery actions with those of local, regional, state, federal, mutual aid, and nonprofit organizations involved with disaster recovery, including but not limited to: the Federal Emergency Management Agency (FEMA), the American Red Cross, the Department of Housing and Urban Development (HUD), the Small Business Administration (SBA), the Environmental Protection Agency (EPA), the Department of Transportation (DOT), the State Emergency Management Agency [or equivalent] and other organizations that may provide disaster assistance. Prior to adoption or amendment of the Recovery Plan by the City Council [or equivalent], such organizations

shall be notified of its proposed content, and comments shall be solicited in a timely manner.

- 5.3 Consultation with Citizens. During the initial and intermediate stages of Recovery Plan formulation as well as prior to its adoption or amendment by the Board of Commissioners, the Recovery Management Organization shall conduct outreach to community stakeholder groups, organize and distribute public announcements, schedule and conduct community workshops and meetings, and/or convene advisory committees composed of representatives of homeowner, business, and community organizations, or implement other means to provide information and consult with members of the public regarding preparation, adoption, or amendment of the Recovery Plan. Public comments shall be solicited in a timely manner during Recovery Plan formulation, adoption, and amendment processes.
- **5.4 Adoption.** Following preparation, update, or revision, the Recovery Plan shall be transmitted to the Board of Commissioners for review and approval. The Board shall hold at least one legally noticed public hearing to receive comments from the public on the Recovery Plan. Following public hearing(s), the Board may adopt or amend the Recovery Plan by resolution, or transmit the plan back to the Recovery Management Organization for further modification prior to final action.
- 5.5 Amendments. The Recovery Management Organization shall address key issues, strategies, and information bearing on the orderly maintenance and periodic amendment of the plan. In preparing amendments, the Recovery Management Organization shall consult in a timely manner with the Board, County departments, businesses and community organizations, and other government entities to obtain information pertinent to possible Recovery Plan amendments.
- 5.6 Implementation. Under policy direction from the Board of Commissioners, the Recovery Management Organization shall be responsible for Recovery Plan implementation. Before a declaration of emergency, the Director shall prepare and submit reports at least annually to fully advise the Board of Commissioners on the progress of preparation, update, or implementation of the Recovery Plan. After a declaration of emergency, the Director shall report to the Board of Commissioners as often as necessary on actions taken to implement the plan in the post-disaster setting, identify policy issues needing Board of Commissioners direction, and receive authorization to proceed with interim plan modifications necessitated by specific circumstances.
- **5.7 Training and Exercises.** The Recovery Management Organization shall organize and conduct periodic training and exercises annually, or more often as necessary, in order to develop, communicate, and update the contents of the Recovery Plan. Such training and exercises will be conducted in coordination with similar training and exercises related to the Emergency Operations Plan.
- 5.8 Coordination with Related Plans. The Recovery Plan shall be coordinated with the Comprehensive General Plan, the Emergency Operations Plan, the Local Hazard Mitigation Plan, and such other related plans as may be pertinent, to avoid inconsistencies between plans. Such related plans shall be periodically amended by the Board of Commissioners to be consistent with key provisions of the Recovery Plan, and vice versa.
- **6. Interim Recovery Strategy.** At the earliest possible time following a declaration of local emergency, the Recovery Management Organization shall prepare an Interim Recovery Strategy.

- **6.1 Content.** The Interim Recovery Strategy shall identify and describe recovery initiatives and action priorities anticipated or underway that are necessitated by specific post- disaster circumstances.
- 6.2 Critical Action Priorities. The Interim Recovery Strategy shall identify critical action priorities, including but not limited to those actions identified under Section 9.0 Temporary Regulations of this chapter, describing for each action its objective, urgency, affected individuals and organizations, funding sources, department responsible, and likely duration. The Interim Recovery Strategy shall separately identify those recovery initiatives and action priorities that are not covered or insufficiently covered by the adopted Recovery Plan, but which in the judgment of the Director are essential to expeditious fulfillment of victims' needs, hazard mitigation imperatives, critical infrastructure restoration, and rebuilding needs, and without which public health, safety, and welfare might otherwise be impeded.
- **6.3 Short-Term Hazard Mitigation Program.** The Interim Recovery Strategy shall include a short-term hazard mitigation program comprised of high-priority actions. Such measures may include urgency ordinances dealing with mitigation and abatement priorities identified under Section 9. Temporary Regulations, or requiring special land-use and development restrictions or structural measures in areas affected by flooding, urban/wildland fire, wind, seismic, or other natural hazards, or remediation of known human-induced or technological hazards such as toxic contamination.
- **6.4 Review and Consultation.** The Interim Recovery Strategy shall be forwarded to the City Council [or equivalent] for review and approval following consultation with FEMA, other governmental agencies, businesses, infrastructure operators, and other citizen and stakeholder representatives. The Director shall periodically report to the City Council regarding Interim Recovery Strategy implementation, and any adjustments that may be required by changing circumstances.
- **6.5 Coordination with Pre-Disaster Recovery Plan and Other Plans.** The Interim Recovery Strategy shall form the basis for periodic amendments to the Recovery Plan, and such other related plans as may be pertinent. It shall identify needed post-disaster amendments to the Pre-Disaster Recovery, Comprehensive Plan, Emergency Operations Plan, or other plans, codes, or ordinances.

<u>Commentary</u>. The purpose of the Interim Recovery Strategy is to structure the flow of local post-disaster short- and long-term recovery actions around a unifying concept that:

1) acknowledges real damage and loss conditions experienced, 2) modifies scenarios underlying the Pre-Disaster Recovery Plan, and 3) translates the new reality into short- term actions pending revision of the Recovery Plan. This may be essential because damage conditions are often likely to be different from those anticipated in the Pre- Disaster Recovery Plan. Preparation of such an interim strategy in the early days of recovery has the benefit of incorporating a positive, proactive emphasis to counter what

can be an overwhelmingly reactive and negative context. The Interim Recovery Strategy can be updated as recovery experience is gained and new issues emerge. It also provides a source from which the Pre-Disaster Recovery Plan and related plans can be updated.

- 7. Hazard Mitigation Program. Prior to a major disaster, the Recovery Management Organization, with City Council concurrence, shall establish a hazard mitigation program by which natural hazards, risks, and vulnerability are addressed for prioritized short-term and long-term mitigation actions leading to reduced disaster losses. The hazard mitigation program shall include preparation and adoption of a Local Hazard Mitigation Plan, amendment of the Comprehensive Plan to include a Natural Hazard/Safety Element [or equivalent], together with emergency actions dealing with immediate hazards abatement, including hazardous materials management.
 - 7.1 Local Hazard Mitigation Plan. The Recovery Management Organization shall prepare for City Council adoption and FEMA approval a Local Hazard Mitigation Plan qualifying the City for receipt of federal Hazard Mitigation Grant Program (HMGP), Flood Mitigation Assistance (FMA), Pre-Disaster Mitigation (PDM), and Severe Repetitive Loss (SRL) grants, under the provisions of the Stafford Act, National Flood Insurance Act, and Disaster Mitigation Act of 2000, as amended. The Local Hazard Mitigation Plan shall include, among other items specified in federal regulations (44 CFR 201.6): a risk assessment describing the type, location, and extent of all natural hazards that can affect the City, vulnerability to such hazards, the types and numbers of existing and future buildings, infrastructure, and critical facilities located in identified hazard areas, and an estimate of the potential dollar losses to vulnerable structures; and a mitigation strategy that provides the City's blueprint for reducing the potential losses identified in the risk assessment. The Local Hazard Mitigation Plan, or its mitigation strategy and other contents, shall be adopted as part of the Natural Hazard/Safety Element [or equivalent] of the Comprehensive Plan.
 - 7.2 Natural Hazard/Safety Element [or equivalent]. The Recovery Management Organization shall prepare for City Council adoption an amendment to the Comprehensive Plan known as the Natural Hazards/Safety Element [or equivalent] including proposed long- and short-term hazard mitigation goals, policies, and actions enhancing long-term safety against future disasters. The Natural Hazard/Safety Element [or equivalent] shall determine and assess the community's vulnerability to known hazards, including climate change impacts, such as: severe flooding; wildland fires; seismic hazards, such as ground shaking and deformation, fault rupture, liquefaction, and tsunamis; dam failure; slope instability, mudslides, landslides, and subsidence; sea level rise, coastal surge and erosion; hurricanes, tornadoes, and other high winds; and human-induced or technological hazards, such as oil spills, natural gas leakage and fires, hazardous and toxic materials contamination, and nuclear power plant and radiological accidents.

Commentary. About a dozen states require inclusion of natural hazards as a mandated subject within their comprehensive plans. For example, a Natural Hazards Element is a required or suggested part of comprehensive plans of Colorado, Idaho, Illinois, and Iowa, and a Safety Element is a required part of comprehensive plans in Arizona, California, and Nevada. Such requirements may have encouraged disaster loss reduction. For example, per capita flood losses were found in one study to be lower for those states which required natural hazards as a subject of the comprehensive plan than for those without such a requirement. Moreover, such comprehensive plan elements provide a context into which communities can fit their Local Hazard Mitigation Plan (LHMP) required under the Disaster Mitigation Act of 2000 as a precondition for eligibility for federal hazard mitigation grants. California provides financial incentives to local jurisdictions that adopt their LHMP as part of the safety element. To the extent that hazard mitigation reduces disaster losses and facilitates recovery, communities stand to benefit from integrating such plans with the Pre-Disaster Recovery Plan.

- 7.3 New Information. As new information is obtained regarding the presence, location, extent, location, and severity of natural and human-induced or technological hazards, or regarding new mitigation techniques, such information shall be made available to the public, and shall be incorporated as soon as possible as amendments to the Local Hazard Mitigation Plan and the Comprehensive Plan through City Council action.
- **8. General Provisions.** The following general provisions shall be applicable to implementation of this chapter:
 - **8.1 Emergency Powers and Procedures.** Following a declaration of local emergency and while such declaration is in force, the Recovery Management Organization shall have authority to exercise powers and procedures authorized by this chapter, including temporary regulations identified below, subject to extension, modification or replacement of all or portions of these provisions by separate ordinances adopted by the City Council [or equivalent].
 - **8.2 Post-Disaster Operations.** The Recovery Management Organization shall coordinate post-disaster recovery operations, including but not limited to: business resumption, damage assessment, demolitions, debris removal, expedited repair permitting, hazards evaluation and mitigation, historical buildings, moratorium procedures, nonconforming buildings and uses, rebuilding plans, restoration of infrastructure, temporary and replacement housing, and such other subjects as may be appropriate, as further specified below.

Coordination with FEMA and Other Agencies. The Recovery Management Organization shall coordinate recovery actions identified under this and following sections with those of state, federal, local, or other mutual organizations involved in disaster recovery, including but not limited to the Federal Emergency Management Agency (FEMA), the American Red Cross, the Department of Housing and Urban Development (HUD), the Small Business Administration (SBA), the State Emergency Management Agency [or equivalent], and other organizations that provide disaster assistance. Intergovernmental coordination tasks include but are not limited to the following: local compliance with all applicable federal and state laws and regulations; provision of information and logistical support; participation in the Multi-Agency Hazard Mitigation Team; cooperation in joint establishment of one-stop service centers for victim support and assistance; and such other coordination tasks as may be required under the specific circumstances of the disaster.

Commentary. A substantial portion of the Stafford Act is devoted to the means by which federal funds are distributed to persons, businesses, local governments, and state governments for disaster relief and recovery. For most communities, this is an important external source from which certain disaster losses can be compensated. Although insurance may be instrumental in personal, household, or business recovery, it has little value for compensating losses incurred from disasters for which insurance is too costly or difficult to obtain, such as earthquake insurance. In addition, some federal assistance is in the form of grants and loans, involving other federal agencies such as HUD and SBA. The federal government has become increasingly interested in coordinating post-disaster victim services and mitigating hazards affecting land use and building construction. Consequently, federal assistance to localities in many instances is contingent upon the adjustment of local recovery and hazard mitigation policies and practices to conform to federal standards, such as elevation of rebuilt structures in floodplain areas.

9.1 Temporary Regulations. The Recovery Management Organization shall have the authority to administer the provisions of this section temporarily modifying provisions of the Municipal Code [or equivalent] dealing with building permits, demolition permits, and restrictions on the use, development, or occupancy of private property, provided that such action, in the opinion of the Director, is reasonably

justifiable for protection of life and property, mitigation of hazardous conditions, avoidance of undue displacement of households or businesses, or prompt restoration of public infrastructure.

Commentary. The following temporary regulations are at the heart of the recovery process. Although state law or city ordinances may authorize some of these functions, it is preferable to have a source of locally adopted regulation which provides direct authority for staff actions taken on behalf of the City Council in line with the Recovery Plan, and provides a rationale for intervention in matters dealing with private property. Among these temporary regulations are provisions dealing with their duration, environmental clearances, debris clearance and hazard abatement, damage assessment, and placarding, development moratoria, temporary use permits, temporary repair permits, deferral of fees for repair and rebuilding permits, nonconforming buildings and uses, one-stop service centers, and demolition of damaged historic buildings. Each of these topics needs careful adaptation to local conditions. It is not possible to fully anticipate in advance the magnitude and distribution of disaster damages, but these preadopted temporary regulations provide a basis for more efficient action substantially less subject to uncertainties found in cities which have not prepared in this manner. Also, it is important to remember that although temporary regulatory modifications outlined here are associated with the municipal code, disaster assistance from federal agencies will be contingent upon compliance with requirements of federal laws and programs, such as the National Flood Insurance Program (NFIP); the National Environmental Policy Act (NEPA), National Historic Preservation Act (NHPA), Endangered Species Act (ESA), and others as applicable. Changes in local ordinance/municipal code, though temporary, will not change these federal requirements.

9.2 Duration. The provisions of this section shall be in effect subject to review by the City Council for a period of 90 days from the date of a local emergency declaration leading to a state-proclaimed emergency and federally declared disaster, or until such time as the local emergency is extended, modified, replaced, or terminated in whole or in part by action of the City Council through separate ordinance.

<u>Commentary</u>. This provision allows for flexibility in the duration of application of the temporary regulations, so that any portion can be terminated, modified, or extended depending upon local circumstances. It also reflects a recognition that "temporary" regulations may be in effect for an extended period of time beyond either termination of the local state of emergency or the 90-day period. Depending upon the severity of disaster damage, it may be necessary for temporary provisions to remain in effect for several years after the disaster.

- 9.3 Environmental Clearances. The provisions of this section enable actions that in the judgment of the Director are justifiable for protection of public health and safety and, therefore, can be reasonably declared to qualify under statutory exemptions of environmental regulations contained in other chapters of the Municipal Code, and within state and federal law. The Director shall provide ongoing monitoring reports to the City Council on environmental issues arising in relation to the Interim Recovery Strategy, the Recovery Plan, and the statutory exemptions.
- 9.4 **Debris Clearance and Hazard Abatement.** The Director shall have the emergency authority to undertake the following actions:
 - a. Debris Removal—Remove from public rights-of-way and/or private property adjoining such rights-of-way any debris, rubble, trees, damaged or destroyed cars, trailers, equipment, or other items of private property, posing a threat to public health or safety;
 - b. **Hazardous Materials**—Remove and/or abate hazardous and toxic substances threatening public health and safety;

- c. **Setbacks of Temporary Buildings**—Create and maintain such additional setbacks for temporary buildings as to assure emergency and through movement of vehicles and pedestrians essential for recovery management;
- d. **Prohibition of Access**—Prohibit public access to areas damaged and/or hazardous to public health:

Other—Take such other actions, which, in the judgment of the Director, are reasonably justified for protection of public health and safety, provision of emergency ingress and egress, assurance of firefighting or ambulance access, restoration of infrastructure, and mitigation of hazardous conditions.

<u>Commentary</u>. Although clearance of privately owned debris is routinely considered a function of local government, it can become very controversial where owners take the position that such property is salvageable and has value (e.g., used brick after an earthquake). Pre-event adoption of such a provision reinforces the expectation that debris clearance functions will be carried out decisively, thus minimizing a problem otherwise compounded by hesitation or ambiguity of intention on the part of the city.

9.5 Damage Assessment and Placarding. The Director shall direct damage assessment teams having authority to conduct field surveys of damaged structures and post placards designating the condition and permitted occupancy of such structures as follows:

<u>Commentary</u>. Damage assessment and the placement of placards identifying whether buildings are safe or unsafe to occupy are two functions having perhaps more profound effects on life, property, and recovery than any other within the post-disaster decision sequence towards which provisions of these temporary regulations are directed.

Damage assessment is undertaken by various entities following a major disaster, usually the city and FEMA. There is at least a twofold purpose for these inspections. One purpose is to determine the degree of structural damage of each building and notify the public about the relative safety of entry and occupancy. This has been a long-standing duty under local government health and safety responsibilities with which building departments are familiar. The other purpose is to quickly estimate the approximate replacement costs of damaged buildings and other property in order to inform the state and federal governments of dollar amounts needed for emergency legislative authorizations. The latter purpose is fraught with difficulty to the extent that hurriedly conducted damage assessments can miss substantial elements of damage and corresponding costs. Moreover, local expertise tends to be limited in the area of deploying common standards and procedures for determining structural damage in order to assess damage in a truly comparable manner.

The most important element of all these concerns is the establishment of standard identification of structural damage both in gross general terms reflected in the red, yellow, and green tag placard systems. The placard language below is adapted from **Model Ordinances for Post-Disaster Recovery and Reconstruction** initially published by the California Governor's Office of Emergency Services. The procedures used to make these basic safety distinctions in the California model ordinance are based on detailed post-disaster inspection methods described by the Applied Technology Council in **ATC-20**, **Procedures for Post-Earthquake Safety Evaluation of Buildings** and **ATC-20-2 Addendum**:

a. **Inspected—Lawful Occupancy Permitted** is to be posted on any building in which no apparent structural hazard has been found. This does not mean other forms of damage that may not temporarily affect occupancy.

b. Restricted Use is to be posted on any building in which damage has resulted in some form of restriction to continued occupancy. The individual posting this placard shall note in general terms the type of damage encountered and shall clearly and concisely note the restrictions on continued occupancy.

Commentary. This is commonly known as the "yellow tag" placard.

c. Unsafe—Do Not Enter or Occupy is to be posted on any building that has been damaged to the extent that continued occupancy poses a threat to life safety. Buildings posted with this placard shall not be entered under any circumstances except as authorized in writing by the department that posted the building or by authorized members of damage assessment teams. The individual posting this placard shall note in general terms the type of damage encountered. This placard is not to be considered a demolition order. This chapter and section number, the name of the department, its address, and phone number shall be permanently affixed to each placard. Once a placard has been attached to a building, it shall not be removed, altered, or covered until done so by an authorized representative of the department or upon written notification from the department. Failure to comply with this prohibition will be considered a misdemeanor punishable by a \$500 fine.

Commentary. This is commonly known as the "red tag" placard.

https://www.atcouncil.org/vmchk/Postearthquake-Damage-and-Safety-Evaluation-of-Buildings/Procedures-for-Postearthquake-Safety-Evaluation-of-Buildings-Addendum/flypage.tpl.html

- 9.6 Development Moratorium. The Director shall have the authority to establish a moratorium on the issuance of building permits, approval of land use applications or other permits and entitlements related to the use, development, and occupancy of private property authorized under other chapters and sections of the Municipal Code and related ordinances, provided that, in the opinion of the Director, such action is reasonably justifiable for protection of life and property and subject to the following:
 - a. **Posting**—Notice of the moratorium shall be posted in a public place and on the Internet, and shall clearly identify the boundaries of the area(s) in which moratorium provisions are in effect, and shall specify the exact nature of the development permits or entitlements that are temporarily held in abeyance;
 - b. **Duration**—The moratorium shall be in effect subject to review by the City Council at the earliest possible time, but no later than 90 days, at which time the Council shall take action to extend, modify, replace, or terminate such moratorium through separate ordinance.

<u>Commentary.</u> After disasters, a prevailing sentiment may often be to act quickly to replicate predisaster building patterns in an effort to "restore normalcy." In many instances, this sentiment prevails as public policy despite the presence of a severe natural hazard condition, thereby reinforcing the chances of repetitive losses. Many examples exist of communities which have allowed rebuilding in a manner that ignored known hazardous conditions, whereas intervention was needed to create greater safety.

To prevent or reduce repetitive losses, a city may choose to interrupt and forestall rebuilding long enough to assess options for avoiding placing buildings and people back in harm's way. This can be done by establishing an emergency moratorium on issuance of repair and rebuilding permits or on land-use approvals in areas where severely hazardous conditions are identified. The hazard

may be newly detected, as in a post- earthquake circumstance where the pattern of structural damage, recent flooding, fresh landslides, or ground subsidence may indicate the need for engineering studies to clearly identify hazards and determine proper solutions.

A moratorium on development may be important for a city to undertake from the standpoint of informed public policy. However, such actions tend to be controversial and unpopular, so it is important to lay the groundwork with the community in advance, if possible. This subsection provides prior authorization through adoption of this ordinance before a major disaster, enabling city staff to act expeditiously in a post-disaster setting to forestall premature issuance of permits in areas shown to be hazardous. Such action is necessarily subject to Council review, ratification, modification, or termination.

- 9.7 Temporary Use Permits. The Director shall have the authority to issue permits in any zone for the temporary use of property that will aid in the immediate restoration of an area adversely impacted by a major disaster, subject to the following provisions:
 - 1. **Critical Facilities**--Any police, fire, emergency medical, or emergency communications facility that will aid in the immediate restoration of the area may be permitted in any zone for the duration of the declared emergency.
 - 2. Other Temporary Uses--Temporary use permits may be issued in any zone, with conditions, as necessary, provided written findings are made establishing a factual basis that the proposed temporary use: 1) will not be detrimental to the immediate neighborhood; 2) will not adversely affect the Comprehensive General Plan or any applicable specific plan; and 3) will contribute in a positive fashion to the reconstruction and recovery of areas adversely impacted by the disaster. Temporary use permits may be issued for a period of one year following the declaration of local emergency and may be extended for an additional year, to a maximum of two years from the declaration of emergency, provided such findings are determined to be still applicable by the end of the first year. If, during the first or the second year, substantial evidence contradicting one or more of the required findings comes to the attention of the Director, then the temporary use permit shall be revoked.

<u>Commentary.</u> Most zoning ordinances have no provisions for temporary use of property following a disaster. A few allow temporary placement of mobile homes on residentially zoned sites pending reconstruction of a residence. Time limits vary, but are usually for a two-year period. After a disaster, special latitude may be needed, however, to support various recovery needs. Care must be taken not to set precedents that will erode or destroy a pre-existing pattern of zoning that the city may wish to protect. The language within this section is modeled after provisions of the Los Angeles recovery ordinance adopted after the Northridge earthquake, titled **Temporary Regulations Relating to Land Use Approvals for Properties Damaged in a Local Emergency**. That ordinance was geared toward the needs of a large and diverse city. Smaller communities may wish to restrict temporary uses to those already allowed by existing zoning, limiting the provision to temporary structures such as tents, domes, or mobile units.

9.8 Temporary Waiver of Repair Permit Requirements for Emergency Repairs. Following a disaster, temporary emergency repairs to secure structures and property damaged in the disaster against further damage or to protect adjoining structures or property may be made without fee or permit where such repairs are not already exempt under other chapters of the Municipal Code. The building official must be notified of such repairs within 10 working days, and regular permits with fees may then be required.

<u>Commentary</u>. This provision is specifically written for repairs which may not be exempt under standard building code permit exemptions but which are justifiable from a public health and safety standpoint to avoid further damage to property after a disaster. It is modeled after a provision of a post-disaster rebuilding ordinance adopted in 1992 by the County of San Bernardino shortly after the Landers-Big Bear earthquake. Written before the earthquake, the ordinance was based on a preevent study titled **Post-Disaster Rebuilding Ordinance and Procedures**, which included a survey of top managers and elected officials regarding various post-disaster rebuilding provisions, such as for nonconforming buildings and uses. Because of the pre-event involvement of top managers and elected officials, it was adopted after the earthquake with no controversy.

9.9 Deferral of Fees for Repair and Rebuilding Permits. Except for temporary repairs issued under provisions of this chapter, all other repairs, restoration, and reconstruction of buildings damaged or destroyed in the disaster shall be approved through permit under the provisions of other chapters of this Code. Fees for such repair and reconstruction permits may be deferred until issuance of certificates of occupancy.

<u>Commentary.</u> Pressure to waive processing fees frequently arises after a disaster when victims are unsure of their sources of financing for rebuilding. It may be inadvisable to succumb to pressures to waive fees due to the ongoing need for cost recovery for disaster-related services at a time revenue flows are uncertain. As an alternative, local governments can buy time by deferring fees to determine the degree to which funds will be found at a later time to help offset victims' fee costs. For example, sometimes the cost of processing fees may be covered by insurance or by federal funds. Deferral of fees until occupancy permit issuance buys time during which to ascertain possible alternate sources without injuring necessary revenue flows to the city treasury. This provision is modeled after similar language in the Los Angeles temporary regulations.

Nonconforming Buildings and Uses. Buildings damaged or destroyed in the disaster that are legally nonconforming as to use, yards, height, number of stories, lot area, floor area, residential density, parking, or other provisions of the Municipal Code specified herein may be repaired and reconstructed in-kind, provided that:

- The building is damaged in such a manner that the structural strength or stability of the building is appreciably lessened by the disaster and is less than the minimum requirements of the Municipal Code for a new building;
- b. The cost of repair is greater than 50 percent of the replacement cost of the building;
- c. All structural, plumbing, electrical, and related requirements of the Municipal Code, as well as any rebuilding requirements imposed by a higher level of government, such as building elevation or basement removal if required under NFIP, are met at current standards:
- d. All natural hazard mitigation requirements of the Municipal Code are met;
- e. Reestablishment of the use or building is in conformance with the National Flood Insurance Program requirements and procedures, or higher community standards;
- f. The building is reconstructed to the same configuration, floor area, height, and occupancy as the original building or structure;
- g. No portion of the building or structure encroaches into an area planned for widening or extension of existing or future streets as determined by the comprehensive general plan or applicable specific plan;

- h. Repair or reconstruction shall commence within two years of the date of the declaration of local emergency in a major disaster and shall be completed within two years of the date on which permits are issued; damaged structures must be secured in accordance with the community's provisions for abandoned structures in order to ensure the health and safety of the public;
- i. Nothing herein shall be interpreted as authorizing the continuation of a nonconforming use beyond the time limits set forth under other sections of the Municipal Code that were applicable to the site prior to the disaster.

<u>Commentary.</u> No recovery issue can be more vexing to planners than whether or not to encourage reestablishment of nonconforming uses and buildings after a disaster.

Planners have sought for decades to write strict provisions in zoning ordinances designed to gradually eliminate nonconforming uses or buildings as they were abandoned, c h a n g e d owners, or were damaged by fire, wind, or water. Such provisions normally prohibit reestablishment of nonconforming uses and buildings where damage exceeds a certain percentage of replacement cost, most often 50 percent. This approach is logical, orderly, and normally equitable when weighing community interests balanced with those of the property owner. However, the thinking behind such provisions has been geared to incremental adjustments or termination of such uses over time, not to sudden circumstances forcing disposition of such uses as a class at a single point in time.

In theory, disasters are seen as an opportunity to eliminate uses that conflict with the prevailing pattern in a neighborhood but that remain because of legal nonconforming status--for example, scattered industrial uses in a residentially zoned neighborhood. In reality, local governments are beset after a disaster by pressures from property owners and other interests to reestablish the previous development pattern, including nonconforming buildings and uses. Such pressures extend beyond the demand to reestablish nonconforming buildings or uses to include waiver of current building, plumbing, and electrical code provisions to the standards in place at the time of construction.

From a risk management, liability exposure, or public safety standpoint, acquiescence to the reduction of such basic health and safety standards in the face of a known hazard can be seen as unacceptable. However, zoning provisions hindering reestablishment of nonconforming buildings or uses tend to be more arguable and are more likely to be modified by city councils under pressures of the moment to restore the status quo. In recognition of such pressures, this model ordinance language offers a straightforward tradeoff approach allowing reestablishment of a nonconforming use or building in return for strict adherence to current structural, plumbing, and electrical code and hazard mitigation requirements. The language assumes existence of a provision commonly found in the Municipal Code authorizing repair or reestablishment of a nonconforming use or building where damage is less than 50% of the replacement cost. It also assumes the building was substantially weakened by the disaster and is below code requirements. This compromise approach recognizes that its application may require the unwelcome decision to accept continuation of disorderly land-use patterns, unless a solution can be found through redevelopment or rezoning. Instead, it places a high value on life safety.

It is important to note, however, that the language of these provisions includes the following important limitations on the economic incentive to reestablish the nonconforming use or building.

- 1) It does not extend any previously stipulated life of the nonconforming use—this is an important disincentive if the costs of replacement cannot be offset by insurance, FEMA assistance, SBA loans or other sources of financial support.
- 2) It does not allow the extent of nonconformance to be increased over that which existed

prior to the disaster, thwarting another common pressure.

It requires strict adherence to <u>current</u> structural, plumbing, electrical, and other requirements of the Municipal Code, any street setbacks stipulated within the comprehensive plan circulation element and related ordinances, as well as any rebuilding requirements imposed by a higher level of government, such as building elevations or basement removals where required by FEMA under the National Flood Insurance Program (NFIP). Note: within NFIP there is no grandfathering for substantially damaged structures (i.e., those damaged in excess of 50% of their pre-event value). Such local, state or federal requirements, though potentially costly, are necessary from a public safety standpoint.

3) It recognizes that compliance with more stringent hazard mitigation requirements may be needed, for example, moving a structure to a less hazardous area on the lot, especially in cases involving increased on-site hazards because of fault rupture, land sliding, coastal erosion, or severe flooding where upgrading to current structural, plumbing, and electrical code requirements may not assure safe occupancy. Compliance with such provisions may reduce or eliminate the possibility of rebuilding, or be sufficiently costly to discourage reestablishment of the use or other nonconforming feature.

The relative importance of post-disaster reestablishment of nonconforming uses and buildings may vary from one jurisdiction to another. Therefore, the most useful time to assess this aspect of post-disaster recovery is before a major disaster, in the course of pre-event planning. Education of the city council in advance can help lessen post-disaster tendencies to compromise critical hazard mitigation and public safety requirements, notwithstanding the outcome on nonconforming use and building requirements.

One-Stop Service Center for Permit, Economic, and Housing Assistance. The Recovery Management Organization shall coordinate the establishment of a one-stop center, staffed by representatives of pertinent City departments, and staff of cooperating organizations, for the purpose of providing coordinated services and assistance to disaster victims for purposes including but not limited to: permit processing to expedite repair of buildings, provision of housing assistance, and encouragement of business resumption and industrial recovery. The Director shall establish such center and procedures in coordination with other governmental entities that may provide services and support, such as FEMA, SBA, HUD, or the State Emergency Management Agency (or equivalent).

<u>Commentary.</u> One-stop service centers have become more common with recent disasters, often combining the presence of multiple agencies to provide better coordination of information needed by disaster victims to obtain essential public and insurance services and to rebuild. A prime example was the Community Restoration and Development Center established by the City of Oakland shortly after the 1991 Oakland Hills Firestorm and operated until mid-1994 with financial support from FEMA. Benefits to be gained for establishing a special one-stop center include accelerated information, integration of services, and expedited permitting. Setting up a specialist team working exclusively on repair and rebuilding permit issues has the added advantage of insulating normal development review from disruption by the recovery process and vice versa.

 Emergency Contractor and Volunteer Certification. The Recovery Management Organization shall have authority to establish a standard certification process for all contractors and volunteers seeking to provide clean-up, repair, or construction services within areas that have experienced disaster damage. In order to be eligible, contractors and volunteers must obtain the proper certification using the following process.

- 2. **Application for Contractor Certification.** Contractors must apply for Contractor Certification at a one-stop center with the location and hours identified by the City. An application processing fee of \$25.00 is required for each contractor firm and may be paid in cash or by check made payable to the City.
- 3. **Application Requirements.** Contractors seeking certification must meet the following minimum insurance and background check requirements.
 - a. Staff will verify that contractors are properly registered and/or licensed with the state contractors' licensing agency of the state within which their business is headquartered.
 - b. The Police Department will conduct a criminal background check on each worker that will be performing services for the contractor's firm.
 - c. Contractors must be licensed for their respective trades through the state contractors' licensing agency within which their business is headquartered and meet minimum insurance required by that state. All other contractor firms seeking to perform projects with a scope of work that exceeds a cost of \$2,000 must provide proof of a general liability insurance policy for an amount lot less than \$1,000,000.
- 4. **Certification Enforcement.** Contractors are subject to the following certification enforcement requirements.
 - a. Proof of certification will be a City-issued photo identification badge for each worker performing clean-up, repair, or construction services within disaster-damaged areas. This must be displayed by each worker at all times within the designated area. Replacement badges will be issued at a cost of \$10.00.
 - b. Individuals without an identification badge will not be permitted to perform clean- up, repair, or construction services.
 - c. Contractors failing to register will be subject to a fine of \$100.00 per day or be subject to imprisonment for not more than 30 days. Each day a violation occurs will constitute a separate offense.
 - d. The City retains the right to suspend or revoke the Contractor Certification.
- 5. Volunteer Certification. Persons volunteering their efforts without compensation for disaster clean-up repair, or construction services must also apply for emergency certification as a volunteer at a one-stop center and receive a photo identification badge. No application processing fee is required for a Volunteer Certification. However, volunteers certified to assist with clean-up, repair, or construction services must be affiliated with a charitable, non-profit organization meeting all preceding Contractor Certification insurance and enforcement requirements.

<u>Commentary.</u> The phenomenon of unscrupulous actions by contractors or persons posing as contractors after a disaster by which advantage is taken of helpless disaster victims is a widely recognized and repetitive problem for which there is little guidance in the professional recovery management literature. The preceding emergency contractor certification provisions have been adapted from a program established by the City of Cedar Rapids, lowa, following a severe flood in 2008. Through implementation of this program, the City of Cedar Rapids turned down over 200 applications for emergency contractor certifications, and made over 30 arrests for program violations. Through notification of over 10,000 contractors, the program also had a substantial preventive effect, discouraging otherwise unscrupulous persons from attempting to take advantage of the post-flood recovery situation.

Although volunteers were certified and issued badges without charge by the City of Cedar Rapids, their program did not explicitly address volunteer certification. Therefore, language is included that addresses this need. Since many cities do not wish to discourage volunteer assistance by the imposition of a seemingly unnecessary requirement, it is a sensitive provision and should be thought through carefully as to how it might work without posing needless barriers to volunteer efforts before inclusion in a local ordinance.

12.0 **Temporary and Permanent Housing.** The Director shall assign staff to work with FEMA, SBA, HUD, the State Emergency Management Agency (or equivalent), and other appropriate governmental and private entities to identify special programs by which provisions can be made for temporary or permanent replacement housing which will help avoid undue displacement of people and businesses. Such programs may include deployment of mobile homes and mobile home parks under the temporary use permit procedures provided in Section 9.6 of this chapter, use of SBA loans and available Section 8 and Community Development Block Grant funds to offset repair and replacement housing costs, and other initiatives appropriate to the conditions found after a major disaster.

Commentary. The issue of post-disaster temporary and permanent replacement housing has grown to one of critical dimensions since Hurricane Katrina. After that event, thousands of households were temporarily housed in trailers for periods far longer than anticipated, under unhealthy conditions due to faulty mobile home design. Relatively little progress has been made since then in finding effective ways by which to handle this issue on a broad scale. This section is essentially a placeholder for language that preferably should be made more specific on the basis of a pre-event plan that anticipates the local levels of housing vulnerability and identifies potential solutions. A great deal more research is needed to find satisfactory solutions for prompt, efficient provision of both interim and replacement housing. With possible downsizing of federal budgets in future years, this issue will become more critical. Also needed is research on feasible incentives for retrofitting a substantial portion of the existing housing stock to reduce vulnerability and risk. This is true in western states susceptible to heightened earthquake risk and for Midwestern and southeastern states under continuing threats of hurricane, tornado, and severe storm damage.

- 13.1 **Demolition of Damaged Historic Buildings.** The Director shall have authority to order the condemnation and demolition of buildings and structures damaged in the disaster under the standard provisions of the Municipal Code, except as otherwise indicated below:
 - 13.2 **Condemnation and Demolition.** Within days after the disaster, the building official [or equivalent] shall notify the State Historic Preservation Officer that one of the following actions will be taken with respect to any building or structure determined by the building official to represent an imminent hazard to public health and safety, or to pose an imminent threat to the public right of way:
 - a. Where possible, within reasonable limits as determined by the building official, the building or structure shall be braced or shored in such a manner as to mitigate the hazard to public health and safety or the hazard to the public right-of-way;
 - b. Whenever bracing or shoring is determined not to be reasonable, the building official shall cause the building or structure to be condemned and immediately demolished. Such condemnation and demolition shall be performed in the interest of public health and safety without a condemnation hearing as otherwise required by the Municipal Code. Prior to commencing demolition, the building official shall photographically record the entire building or structure.
 - 13.3 **Notice of Condemnation.** If, after the specified time frame noted in Subsection 8.1 of this chapter and less than 30 days after the disaster, a historic building or structure is determined by the building official to represent a hazard to the health and safety of the public or to pose a threat to the public right of way, the building official shall duly notify the building owner of the intent to proceed with a condemnation hearing within business days of the notice in accordance with Municipal Code Section______; the building official shall also notify FEMA, in accordance with the National Historic Preservation Act of 1966, as amended, of the intent to hold a condemnation hearing.
 - 13.4 **Request to FEMA to Demolish.** Within 30 days after the disaster, for any historic building or structure that the building official and the owner have agreed to demolish, the building official shall submit to FEMA, in accordance with the National Historic Preservation Act of 1966, as amended, a request to demolish. Such request shall include all substantiating data.
 - 13.5 **Historic Building Demolition Review.** If after 30 days from the event, the building official and the owner of a historic building or structure agree that the building or structure should be demolished, such action will be subject to the review process established by the National Historic Preservation Act of 1966, as amended.

<u>Commentary</u>. A difficult aspect of recovery in older communities is dealing with damaged historic structures. Since these can be very old, measures needed to make them structurally sound may be more difficult and costly than normal. Because of the controversy frequently associated with this issue, vocal opposition may emerge when a

badly damaged historical structure is considered for demolition. Therefore, it is wise to have language already in place to guide planning and building officials who may be involved. The National Historic Preservation Act of 1966, as amended, identifies steps—that must be taken by a jurisdiction or owner to mitigate public health and safety—hazards resulting from disaster-caused damage. The intent is to establish predictable—rules by which proposed demolitions, except in extreme cases of danger to the public, can—be reviewed by state and

federal officials in order to provide time to identify preservation options. The review process is intended to discourage hasty demolition action by local officials when such action may not be justified.

The preceding language is adapted from provisions of the **Uniform Code for the Abatement of Dangerous Buildings.** It provides specific time frames and actions for abatement of hazards created by damage to historic buildings. The important element of judgment here is the establishment of a specific time frame for declaring a structure an imminent hazard to public health and safety justifying immediate demolition without a condemnation hearing. Such time frames are generally from three to five days, though sometimes stretched to ten. After the established time frame, the threat may no longer be justified as imminent and, therefore, the remaining procedures kick in.

14.0 **Severability.** If any provision of this chapter is found to be unconstitutional or otherwise invalid by any court of competent jurisdiction, such invalidity shall not affect the remaining provisions, which can be implemented without the invalid provision, and, to this end, the provisions of this ordinance are declared to be severable.

Appendix V: Recommendations

This is a consolidated list of projects identified in each individual RSF Annex for the County to complete as suggested pre-disaster measures.

	Recommended Projects				
RSF	Priority Project	Champion	Potential Funding Mechanisms		
1	Identify generators for main infrastructure				
1	Create fuel plan				
1	Create disaster security plan	Brantley County Sheriff's Office			
1	Procure pre-disaster contracts for recovery and debris	County Manager			
1	Create communications plan				
1	Develop zoning regulations	Brantley County Planning Commission			
1	Create memorandum of understanding between cities and counties				
1	Create plan for airport use in a disaster				
2	Identify housing areas for on-site contractors				
2	Determine hierarchy of need in terms of re-opening businesses by prioritizing businesses for the utility companies				
3	Ensure there are generators at facilities across the County				
3	Create volunteer lists in case of a disaster				
3	Create patient priority lists in case of evacuation				
3	Make accessible lists of county residents with disabilities				
3	Keep sufficient store of medical supplies				
3	Create EMS triage plan				
3	Create pet sheltering plan and clearance system				
3	Identify ways to communicate if a disaster should occur				
3	Ensure county buildings that will act as shelters are to hurricane standards				

3	Create pre-disaster checklist		
4	Find and designate county owned properties.		
4	Identify potential issues at each sheltering site (i.e. power, water, etc.)		
4	Coordinate food services in shelters with RSF-7		
4	Identify emergency shelters in the County		
4	Coordinate placement of mobile homes from FEMA		
5	Identify list of roads for paving		
5	Apply for grant to obtain debris site		
5	Identify issues within current drainage system		
5	Identify roads and bridges that may flood		
5	Obtain stand-by contract for debris management services		
6	Draft floodplain ordinance	Brantley County	
6	Define historical sites	Brantley County Historical Society	
6	Identify cemetery ordinances	Brantley County Historical Society	
6	Identify floodplain ordinances	Brantley County	
7	Establish VOAD in Brantley County	Brantley County Firefighter's Association	

Appendix VI: Disaster Funding Programs

Federal Pre-Disaster Funding Programs				
Program	Program Purpose			
Pre-Disaster Mitigation (PDM)	To assist communities to implement hazard mitigation programs designed to reduce overall risk to the population and structures before the next disaster occurs.			
Community Assistance Program State Support Services Element (CAP-SSSE)	To ensure that communities participating in the National Flood Insurance Program (NFIP) are achieving flood loss reduction measures consistent with program direction. The CAP-SSSEE is intended to identify, prevent, and resolve floodplain management issues in participating communities before they develop into problems requiring enforcement action.			
Community Development Block Grant (CDBG) (also see post- disaster funding)	To provide for long-term needs, such as acquisition, rehabilitation or reconstruction of damaged properties and facilities and redevelopment of disaster-affected areas. Funds may also be used for emergency response activities, such as debris clearance and demolition, extraordinary increases in the level of necessary public services.			
Emergency Management Program Assistance (EMPA)	To administer the Emergency Management Preparedness and Assistance Trust Fund. Within this program is the Municipal Grant Program, in which localities can apply for up to \$50,000 worth of grant money. Also included is the Open Competitive Grant Program in which cities, counties, not-for-profits, etc. can apply for up to \$300,000 in grant money.			
The Federal Assistance for Beach Renourishment Program	Provides up to 65% of the costs to renourish beaches and for up to 50 years of periodic maintenance.			
Flood Control Projects	To reduce flood damages through projects not specifically authorized by Congress.			
Flood Mitigation Assistance	To fund cost effective measures to states and communities that reduce or eliminate the long-term risk of flood damage to buildings, manufactured homes, and other insurable structures.			
Flood Plain Management Services	To promote appropriate recognition of flood hazards in land and water use planning and development through the provision of flood and flood plain related data, technical services, and guidance.			
Flood Prevention, Emergency Advance Measures	To mitigate, before an event, the potential loss of life and damages to property due to floods.			
Grants & Loans for Public Works & Development Facilities	To provide financial assistance for the construction of public facilities needed to initiate and encourage the creation or retention of permanent jobs in the private sector in designated areas where economic growth is lagging.			
Hazardous Materials Training Program - Implementation of the Superfund Amendment and Reauthorization Act (SARA) of 1986	To make funding available to support programs of state, local, and tribal governments, and universities to improve emergency planning, preparedness, mitigation, response, and recovery capabilities. These programs must provide a special emphasis on emergencies associated with hazardous chemicals.			

Insurance Program, National Flood (NFIP)	To enable individuals to purchase insurance against losses from physical damage to or loss of buildings and or contents therein caused by floods, mudflow, or flood-related erosion, and to promote wise floodplain management practices in the nation's flood prone areas.
Payments to States in Lieu of Real Estate Taxes	To compensate local taxing units for the loss of taxes from federally acquired lands, 75% of all monies received or deposited in the Treasury during any fiscal year for the account of leasing of lands acquired by the United States for flood control, navigation and allied purposes, including the development of hydroelectric power, are paid at the end of each year to the States in which such property is situated.
Protection, Clearing and Straightening Channels	To restore channels for purposes of navigation or flood control.
Protection of Essential Highways, Highway Bridge Approaches, and Public Works	To provide bank protection of highways, highway bridges, essential public works, churches, hospitals, schools, and other nonprofit public services endangered by flood caused erosion.
Public Works Impact Projects Program (PWIP) (11.304)	To provide financial assistance in the construction of public facilities for the purpose of providing immediate useful work to unemployed and underemployed persons in designated project areas.
Snagging and Clearing for Flood Control	To reduce flood damage.
Federal Post-Disaster Funding Programs	
1 80	3 - 3
Program Name	Program Purpose
	3 3
Program Name Community Development Block Grants (CDBG)/Entitlement	Program Purpose To develop viable urban communities by providing decent housing and a suitable living environment, and by expanding economic
Program Name Community Development Block Grants (CDBG)/Entitlement Grants Community Development Block Grants (CDBG)/State's	Program Purpose To develop viable urban communities by providing decent housing and a suitable living environment, and by expanding economic opportunities, principally for low to moderate-income individuals. To develop viable urban communities by providing decent housing and a suitable living environment, and by expanding economic
Program Name Community Development Block Grants (CDBG)/Entitlement Grants Community Development Block Grants (CDBG)/State's Program	Program Purpose To develop viable urban communities by providing decent housing and a suitable living environment, and by expanding economic opportunities, principally for low to moderate-income individuals. To develop viable urban communities by providing decent housing and a suitable living environment, and by expanding economic opportunities, principally for low to moderate-income individuals. To assist disaster victims for unmet disaster related needs. When Cora C. Brown of Kansas City, Missouri, died in 1977, she left a portion of her estate to the Federal Government as a special fund to
Program Name Community Development Block Grants (CDBG)/Entitlement Grants Community Development Block Grants (CDBG)/State's Program Cora C. Brown Fund FEMA Community Disaster Loan	Program Purpose To develop viable urban communities by providing decent housing and a suitable living environment, and by expanding economic opportunities, principally for low to moderate-income individuals. To develop viable urban communities by providing decent housing and a suitable living environment, and by expanding economic opportunities, principally for low to moderate-income individuals. To assist disaster victims for unmet disaster related needs. When Cora C. Brown of Kansas City, Missouri, died in 1977, she left a portion of her estate to the Federal Government as a special fund to be used solely for the relief of human suffering caused by disasters. The Community Disaster Loan (CDL) Program provides operational funding to help local governments that have incurred a significant loss in revenue, due to a major disaster, that has or will adversely affect their ability to provide essential municipal services. This program

	emergency has been determined to exist. The program provides assistance to eligible livestock producers for losses of feed grain crops, forage, and grazing.
Economic Injury Disaster Loans (EIDL)	To assist businesses suffering economic injury as a result of certain Presidential, Secretary of Agriculture, and/or Small Business Administration declared disasters.
Emergency Conservation Program	To enable farmers to perform emergency conservation measures to control wind erosion on farmlands, or to rehabilitate farmlands damaged by wind erosion, floods, hurricanes, or other natural disasters and to carry out emergency water conservation or water enhancing measures during period of severe drought.
Emergency Operations Flood Response and Post Flood Response	To provide emergency flood response and post flood response assistance as required to supplement state and local efforts and capabilities in time of flood coastal storm.
Emergency Shelter Grants Program (ESG)	To provide financial assistance to renovate or convert buildings for use as emergency shelters for the homeless. Grant funds may also be used to operate the shelter (excluding staff) and pay for certain support services.
Federal Transit Administration (FTA) Emergency Relief	FTA may provide assistance to public transit operators for protecting, repairing, and/or replacing equipment and facilities that may suffer or have suffered serious damage in an emergency or major disaster.
Federal Highway Administration (FHWA) Emergency Relief	Assistance for the repair or reconstruction of federal-aid highways and roads on federal lands which have suffered serious damage as a result of (1) natural disasters, or (2) catastrophic failures from an external cause.
Natural Resources Conservation Service (NRCS) Emergency Watershed Protection Program	The U.S. Department of Agriculture's NRCS administers the Emergency Watershed Protection Program, which responds to emergencies created by natural disasters. It is not necessary for a national emergency to be declared for an area to be eligible for assistance. The program is designed to help people and conserve natural resources by relieving imminent hazards to life and property caused by floods, fires, windstorms, and other natural occurrences.
Federal Emergency Shelter Grants Program for the Homeless	For the provision of emergency shelter and essential support services to the homeless. Funds may be used for structural improvements to shelters, shelter operating expenses, furnishings and equipment, and other services.
Hazard Mitigation Grant Program (HMGP)	To prevent future losses of lives and property due to disaster; to implement state or local hazard mitigation plans; to enable mitigation measures to be implemented during immediate recovery from a disaster; and to provide funding for previously identified mitigation measures to benefit the disaster area.
FEMA Individual Assistance	FEMA's Individual Assistance Program provides services to individuals and households that are impacted by disasters. These include crisis counseling, disaster unemployment assistance, disaster legal services, and housing assistance.
Small Business Administration (SBA) Disaster Loans	The Small Business Administration (SBA) provides disaster loans to homeowners, renters, businesses, and private nonprofit organizations to repair or replace real estate, property, equipment, inventory and

	other business assets that have been damaged or destroyed by declared disasters.
FEMA Public Assistance Program	To provide supplemental assistance to States, local governments, and certain private nonprofit organizations to alleviate suffering and hardship resulting from major disasters or emergencies declared by the President. Public Assistance (PA) provides funding for the repair, restoration, reconstruction, or replacement of a public facility or infrastructure damaged or destroyed by a disaster. Eligible applicants
	at the county level include local governments and certain private non-profit (PNP) organizations. Eligible PNP's include educational, emergency, medical, rehabilitation, and temporary or permanent custodial care facilities, utilities, and other PNP facilities which provide essential governmental services to the general public. PA funds may not be used when other funding sources are available, such as insurance, to avoid the duplication of benefits. To be eligible, funding must be required as a result of a major disaster event, be located within the designated disaster area, and be the legal
	responsibility of the eligible applicant. Public Assistance funding is provided in 7 categories: • Emergency Work: • Category A: Debris Removal • Category B: Emergency Protective Measures • Permanent Work: • Category C: Roads and Bridges • Category D: Water Control Facilities • Category E: Buildings and Equipment • Category F: Utilities • Category G: Parks and Recreational Facilities
U.S. Department of Labor (DOL) National Emergency Grants (NEG)	NEGs temporarily expand the service capacity of Workforce Investment Act Dislocated Worker training and employment programs at the State and local levels by providing funding assistance in response to large, unexpected economic events that cause significant job losses.