# Status of Research and Management of Red Drum Sciaenops ocellatus in Georgia - 2022 Update



May 2022

## **Executive Summary**

The Red Drum *Sciaenops ocellatus* is the state saltwater fish of Georgia and one of the most popular saltwater angling species in the state. The Coastal Resources Division (CRD) of Georgia Department of Natural Resources (DNR) is responsible for management and monitoring the Red Drum population within the state.

Red Drum are long-lived and have a complex life history exposing them to a range of threats and fishing pressures. Early life stages utilize estuarine environments and adults inhabit nearshore marine environments. In order to manage Red Drum in Georgia, CRD has several research and monitoring programs to sample Red Drum. These data are used internally to monitor population trends and externally in regional stock assessments. CRD surveys include the Marine Sportfish Population Health Survey (MSPHS), Gill Net and Trammel Net Surveys (juveniles), Coastal Longline Survey (adults), Carcass Recovery Program (legal fish), Escapement Project (sub-adults), and Cooperative Angler Tagging Program (all sizes). Additionally, fishery dependent data is collected through the NOAA Fisheries Marine Recreational Information Program (MRIP).

We evaluated data and trends from these sampling programs together to determine the status of the Georgia Red Drum population. The results suggested that Red Drum numbers are variable, but stable over time. During 2020 there was a decline in numbers throughout the state, but these were in line with past decreases and typically followed by rebounds the following year. In 2021 these rebounds were realized across all state surveys and data sources.

A new Escapement Project is producing useful results in demonstrating movement patterns of sub-adult fish. Red Drum movement varies by size, in that larger fish, at or above the upper slot limit, move around estuaries much more than smaller fish. Offshore movement patterns seem to indicate a number of Wassaw Sound fish move north into South Carolina nearshore waters.

The Cooperative Angler Tagging Project is providing information about angler harvest behavior and fishing mortality. In general, tag reporting and release rates are high, and fishing mortality is low. Overall about 56% of legal-sized tagged Red Drum are released when caught by anglers. Fishing mortality from 2017-present averages 0.078 annually and is relatively stable.

In addition to these surveys, CRD has also conducted satisfaction surveys in 2017 and 2021 to assess the condition of the Red Drum fishery from anglers fishermen. The results of the 2017 survey showed that recreational anglers and charter guides were generally satisfied with their Red Drum fishing and state regulations, although guides somewhat less so. Recreational anglers preferred the current (5 fish) or higher bag limit, while guides wanted a lower bag limit. Overall, anglers release approximately half of the legal Red Drum they catch. Results of the 2021 survey show declining satisfaction among both groups in all four general satisfaction questions (Red Drum fishing in general, number caught, size caught, and current regulations). While the majority of anglers and guides still oppose a Red Drum harvest season (as in the 2017 survey), the majority of both groups support a Red Drum vessel limit. Though most anglers still prefer a bag limit of 5 or more fish, a larger percentage of anglers now support a decreased bag limit.

Some of the issues with angler satisfaction may be related to changes in angler preferences. A catch-and-release ethic may be becoming more prevalent over harvest-oriented fishing. Effort, as measured by MRIP, has been increasing steadily in Georgia over time, and this may also be impacting the availability of fish to anglers. Increased targeting of adult Red Drum is a concern as this has greater impacts to mature spawning fish. Interest in this fishery has been observed here and in other states and, even though it is a non-harvest fishery, increased handling and discard mortality is detrimental to the health of the population as a whole.

Regional stock assessments conducted by the Atlantic States Marine Fisheries Commission (ASMFC) in 2009 and 2017 determined that the Southern (SC, GA, FL) Red Drum stocks were not undergoing overfishing and that recruitment was relatively stable, but variable. A new ASMFC benchmark stock assessment for Red Drum will be conducted in 2024. Georgia recreational landings data, gill net, tagging, and longline survey data have been used in these previous assessments and will be used in the 2024 benchmark.

Red Drum abundance in Georgia and the southeast region is likely driven by broad environmental conditions. Threats to Red Drum populations include impairment of habitat due to coastal development and pollution, increased fishing effort, increased targeting of adults in catch-and-release fisheries, and possible regional shifts due to climate change. In light of these factors, it is important that CRD continues to closely monitor Georgia's Red Drum.

# Introduction

The Red Drum *Sciaenops ocellatus* is the state saltwater fish of Georgia and one of the most popular saltwater angling species in the state. The Coastal Resources Division (CRD) of Georgia Department of Natural Resources (DNR) is responsible for management of the Red Drum population within the state.

Red Drum are long-lived and have a complex life history. Red Drum eggs are deposited in estuaries where the young remain for several years. At approximately 2-3 years old Red Drum leave estuaries and enter the ocean, where they spend most of their adult life, returning to estuaries to spawn. Red Drum can live to be over 60 years old and greater than 40.8 kg (90 lb). Males mature between ages 1-4 and females between 3-6. This life history means Red Drum use a variety of habitats and are exposed to a range of threats and fishing pressures.

In order to manage Red Drum, CRD has several research and monitoring programs to inform us about the status of the population. These data are used internally to monitor population trends and externally in regional stock assessments. Improvements are made to sampling programs as data gaps are identified and funds are available. The 2017 License Enhancement Funding initiative has been an important source of funds for project improvements and expansions.

Red Drum data are presented regularly at meetings of Georgia's Finfish Advisory Panel (FAP). The FAP serves as a conduit between the public and CRD.

# **Fishery Background**

Georgia has a long history of implementing regulations to protect Red Drum and their habitat in order to conserve the population and provide angler opportunities (Table 1). Harvest of Red Drum in the exclusive economic zone (EEZ) has been prohibited since 1989. The state implemented gamefish status for Red Drum in 2013 which prohibits sale, purchase, and transport of the species, effectively ending commercial harvest.

Anglers consistently rate Red Drum in the top three most targeted species based on the NOAA Fisheries Marine Recreational Information Program (MRIP). The estuarine fishery is prosecuted throughout the year from piers, private boats, and by for-hire anglers. Since the mid-1990s, the for-hire sector has increasingly targeted large Red Drum in a catch-and-release trophy fishery. Through MRIP, we are able to collect fisheries dependent information about the fishery, such as Red Drum catch and harvest (Figure 1) and size at harvest (Figure 2) through time. We can also use MRIP data to evaluate regional differences across the state, such as comparing catch and harvest in the northern (South Carolina to Altamaha River) and southern (Altamaha River to Florida) portions of the coast (Figure 3). This fishery dependent information, combined with our inhouse fisheries surveys, helps to provide a fuller picture of the Red Drum fishery.

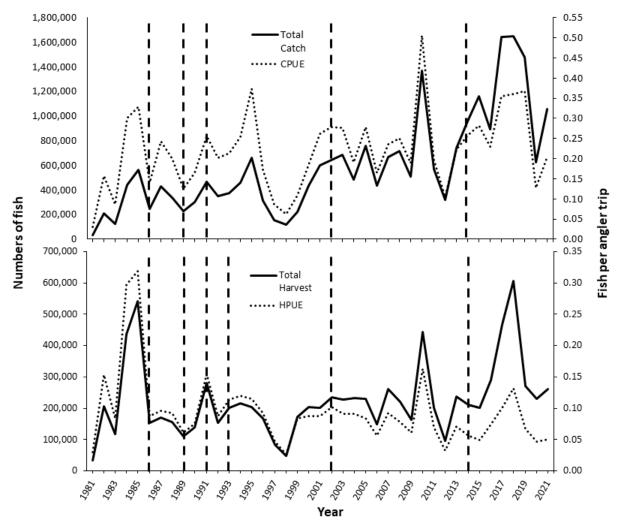


Figure 1. Estimated Red Drum catch (a; total number of fish caught and kept or released) and harvest (b; number of fish kept) from 1981-2021. Solid lines are numbers of fish, while dotted lines are catch-per-unit-effort (CPUE). Vertical dashed lines indicate changes in management regulations.

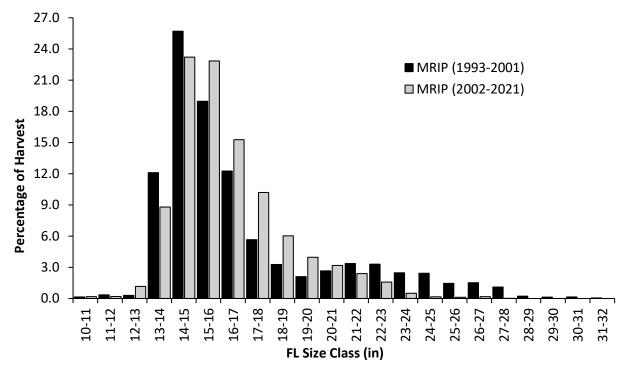


Figure 2. Fork length (FL) distribution of Red Drum harvested in Georgia based on MRIP Data. Data from 1993-2001 were based on a 14-27 in slot, while data from 2002-2021 were based on a 14-23 in slot.

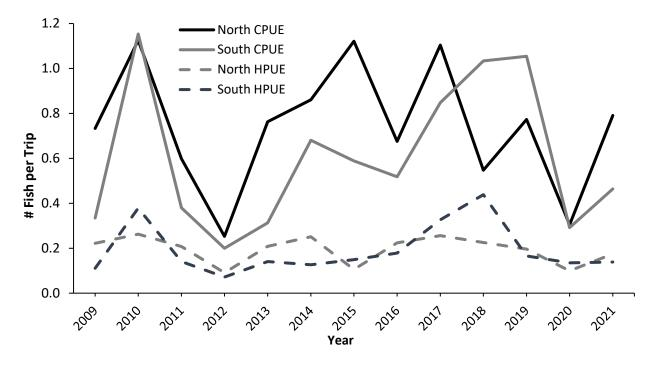


Figure 3. Red Drum catch-per-unit effort (CPUE) and harvest per-unit effort (HPUE) in northern and southern areas of the Georgia Coast from 2009-2020. The northern area includes Doboy Sound to the South Carolina border while the southern area includes from the Altamaha River to the Florida border.

Year	Regulation						
1957	Prohibition of the use of gill nets in Georgia's estuarine waters (except for shad and diamond back terrapins)						
1986	14-inch minimum-size and only 2 fish over 32-inches						
1989	Year-round season; 14-inch minimum-size, 10 fish daily creel and only 2 fish over 32 inches						
1989	Exclusive economic zone (3-200 miles) closed to harvest of Red Drum						
1991	Year-round season; 14-inch minimum-size, 5 fish daily creel and only 1 fish over 27 inches						
1992	Possession limit of 5 fish						
1993	Year-round season; 14-27 inch slot; 5 fish daily creel and 5 fish possession limit						
2002	Year-round season; 14-23 inch slot; 5 fish daily creel and 5 fish possession limit						
2013	State implements game fish status for Red Drum						

Table 1. Key events in the management and regulation of the Red Drum fishery in Georgia.

# **Regional Stock Assessments**

#### 2009 Atlantic States Marine Fisheries Commission (ASMFC) Benchmark Assessment

A benchmark stock assessment performed by ASMFC determined that overfishing was not occurring in the southern stock (South Carolina to Florida). There was not enough information to determine if the stock was overfished. Juvenile recruitment was seen to be stable and Spawning Potential Ratio (SPR; the proportion of the unfished reproductive potential left at any given level of fishing pressure) was estimated to be 49.5% - above the 30% management threshold. There were limited data on adult fish (age-4+) and a high degree of uncertainty in estimates that prevented an estimate of absolute abundance. The exploitation rate in the southern stock was variable but showed a slight increasing trend since the early 1990s. Tagging data in the northern region (New Jersey to North Carolina) provided fishing mortality data that improved estimates in that region. Georgia recreational landings data and gill net survey data were used in the assessment.

## 2017 Atlantic States Marine Fisheries Commission Benchmark Assessment

A benchmark stock assessment performed by ASMFC determined that overfishing was not occurring in the southern stock. The mean SPR from 2011 to 2013 was 53.5% in the southern stock, above the 30% overfishing and 40% target thresholds. Annual recruitment variability was high with little net increase or decrease. As with the 2009 assessment, limited adult data meant that absolute abundance could not be estimated for northern or southern stocks. Georgia recreational landings data, gill net, and longline survey data were used in the assessment.

#### 2022 Atlantic States Marine Fisheries Commission Simulation Assessment

A simulation assessment was completed in 2022 to evaluate the performance of three candidate stock assessment approaches (i.e., Stock Synthesis, Statistical Catch at Age, Stoplight Approach) being considered for the next ASMFC benchmark assessment. Each candidate model was applied to a simulated Red Drum population that was created from empirical data. Because the same data were used by all models, this allowed for side-by-side comparisons of model performance. The Stock Synthesis approach was the strongest performing model and was selected for use in the benchmark assessment scheduled for 2024.

# **Research and Survey Project Overviews**

As part of Red Drum management in Georgia, there are several active surveys and research projects that focus on different aspects of the Red Drum fishery and biology. Data collected are used to create long term uninterrupted indexes of relative abundance, monitor trends in populations and determine the efficacy of current management practices. Descriptions of these projects are provided here.

### Marine Sportfish Population Health Survey (MSPHS)

In early 2000, staff from the Marine Fisheries Section of CRD recognized the need for longterm, uninterrupted fishery surveys to monitor trends in population abundance and to determine the efficacy of current management practices. Based on that need, the MSPHS was created in 2003. The purpose of the survey was to collect timely and relevant data on the age structure, abundance, and habitat preferences of selected marine finfish species popular with inshore and nearshore recreational anglers through two random stratified efforts with different gears: gill and trammel nets.

The survey area consisted of three Georgia estuarine systems: Wassaw and St. Andrew sounds and the Altamaha River System.

- -Wassaw Sound, located in Chatham County, is bordered by the city of Savannah, the largest metropolitan area on the Georgia coast. The northern portion of Wassaw Sound exhibits moderate variability in salinity and water temperature due to influence from the Savannah River.
- -The Altamaha River lies within the northern and southern portions of Glynn and McIntosh counties. Most of the land surrounding the Altamaha River System is undeveloped and managed by the state of Georgia and the federal government as wildlife management areas and a national wildlife refuge. Due to freshwater influence of the Altamaha River, salinity and water temperature are highly variable in the estuary. Altamaha River System sampling is divided into three regions: Doboy Sound in the northern part of the system, the Altamaha River proper along the main channel, and the Hampton River in the southern part of the system.
- St. Andrew Sound was added to the survey in 2019 to provide information from a sound system in the southern part of the state. Data from this survey are still preliminary and an index has not been established yet.

#### Gill Net Survey (Young-of-Year Red Drum Survey)

To determine Red Drum relative abundance and recruitment, the gill net survey was conducted in the Altamaha River System and Wassaw Sound from June through August annually. In the Altamaha River System, 36 stations were sampled each month from a pool of 60 total sites using a hybrid stratified random and fixed station design (Figure 4). There were 8 fixed stations, with twenty-eight stations randomly selected from the remaining 52 stations. The stations within the Altamaha River System were divided between the areas of Hampton River, Altamaha River, and Doboy Sound. A total of 108 gill net sets are performed in the Altamaha River, Hampton River, and Doboy Sound regions annually. In Wassaw Sound, 36 stations are selected and sampled from a pool of 70 total stations using a hybrid stratified random and fixed station design (Figure 5). There were five fixed stations and 31 randomly selected stations. A total of 108 gill net sets are performed in Wassaw Sound annually.

Survey gear was a single panel gill net. The net measured 91 m by 3 m (300 ft long by 9 ft deep). The panel had 64 mm (2.5 in) stretched mesh. The net had a 12.7 mm (0.5 in) diameter float rope and a 34 kg (75 lb) lead line. An 11 kg (25 lb) anchor chain was attached to each end of the lead line, and a large bullet float was attached to each end of the float line.

#### Trammel Net Survey

The trammel net survey was conducted in the Altamaha River System and Wassaw Sound from September through November annually. In Altamaha, 25 stations were sampled each month from a pool of 64 total stations; in Wassaw, 25 stations were selected and sampled each month from a pool of 38 total stations. A total of 150 trammel net sets were performed during the sampling season. No stations were sampled more than once each month. Stations were selected and sampled using a stratified random sampling design.

The trammel net was 91 m by 2.1 m (300 ft long by 7 ft deep). The two outer panels had 356 mm (14 in) stretched mesh, and the inner panel had 70 mm (2.75 in) stretched mesh. The net had a one-inch diameter float rope and a 75 kg (165 lb) lead line. An 11 kg (25 lb) anchor chain was attached to each end of the lead line, and a large bullet float was attached to each end of the float line.

#### **General Sampling Methods**

A sampling event consisted of a single net set. All sampling occurred during the last three hours of ebb tide during daylight hours. The net was deployed in a semi-circle along the shore by boat. Net deployment was done against the tidal current. Immediately after deployment, the net was actively fished by making two to three passes with the boat in the area enclosed by the net. After the last pass was made, the net was retrieved starting with the portion that was deployed first. All fish caught in the net were placed in a floating mesh holding pen. After the net was fully retrieved, the entire catch was processed for biological data and released.



Figure 4. Altamaha River System pool of available sampling stations. Gill net stations are represented by yellow dots. Trammel net stations are represented by green dots. Stations surveyed by both gear types are represented by blue dots.



Figure 5. Wassaw Sound pool of available sampling stations. Gill net stations are represented by yellow dots. Trammel net stations are represented by green dots. Stations surveyed by both gear types are represented by blue dots.

## Marine Sportfish Carcass Recovery Project (MSCRP)

#### **Overview**

In the fall of 1997, CRD initiated the MSCRP. This project takes advantage of the fishing efforts of hundreds of anglers by recycling filleted fish carcasses, normally discarded by anglers, into a source of much needed data on Georgia's marine sportfish. The information provided by fish carcasses was used in a variety of analyses, all of which help biologists and managers better understand the status of Georgia's coastal fish populations. These data can be used in a descriptive manner to examine trends in the size and age structure of a population such as tracking changes in the mean size of Red Drum over time.

#### Methods

Chest freezers were placed near the fish cleaning stations at selected locations along the Georgia coast. Each freezer was marked with an identifying sign and a list of target fish species. Inside the freezer was a supply of plastic bags, information cards, and pens. Each bag placed in the freezer contained a completed angler information card and filleted carcasses, with head and tail intact. Cooperating anglers who participated were provided rewards such as hats, t-shirts, stickers, and other items to help promote the project.

CRD staff thawed bags and processed the donated fish carcasses for biological information. Each fish was identified to species, the fish length measured, sex determined when possible, and the otoliths (commonly called ear bones) were removed. The otoliths were then evaluated using computer-aided image analysis to determine an accurate age of the fish. This was accomplished by taking a thin section of the otolith and counting the rings like the rings on a tree.

## Coastal Longline Survey (CLS)

#### **Overview**

CRD utilized a near shore Red Drum bottom longline survey encompassing state and federal waters off the coast of Georgia. Changes in sampling design have occurred over time with the goal of improving the survey (Table 2). These changes have included changes in bait, hook size, sampling period and area. Sampling in 2021 occurred in waters of Doboy Sound to St. Marys River annually in Georgia from June to December. Stations were randomly chosen from a subset of sites identified as areas with high encounter probabilities. Three strata were delineated off Georgia (inshore; near shore; offshore) and sampling efforts were proportionally allocated to match the emigration pattern of adult Red Drum. All stations were sampled during daylight hours and are generally located in water depths between 4 and 19 m (13 and 65 ft).

#### Methods

The longline was deployed from the R/V Marguerite (2006-2021 47 ft offshore vessel. The mainline was made of 600 lb monofilament and was approximately 0.5 NM (0.9 km) in length. A total of 60 droplines were attached to the mainline, where each dropline consisted of a longline snap, 0.46 m (1.5 ft) of 200 lb monofilament, and a 15/0 circle hook on the terminal end. Hooks were not offset and had barbs depressed. The total soak time was 30 minutes with half of the hooks baited with squid and the other half baited with mullet. Red Drum were measured, weighed, fin clipped, and tagged. All other specimens were identified and counted. All Red Drum and other specimens were released.

Sampling Design						
Nov 2006 – Dec 2006:	Pilot Season Random stratified based on Region (South GA and North FL) and Zone (Estuary, 0-3nm, 3-12nm). Grids ½ x ½ nm. Sep - Dec station allocation shifts from inshore to offshore					
Nov 2006 – Present:						
2007 - 2011:	Adaptive approach employed for Red Drum Sampling					
2018 - 2021:	Region NFL dropped					
Sampling Period						
2006 - 2017:	Monthly Sampling by Zone. 25 stations					
2018 – 2021:	Quarterly Sampling by Zone. 6-week time frame. 35 stations.					
Bait Type						
2006:	100% mackerel					
2007:	50% of hooks mackerel, 50% squid					
2008 – 2015:	100% squid					
2016 – 2021:	50% of hooks mullet, 50% squid					
Hook Size						
2006 – 2007:	15/0					
2008 – 2015:	50% of hooks 15/0, 50% 12/0					
2016 - 2021:	15/0					

**Table 2.** Georgia Coastal Longline Survey sampling methodologies. November 2006 – December 2021.

## **Red Drum Escapement Project**

#### **Overview**

Starting in fall 2019 CRD began an autonomous acoustic telemetry project to study the movement of Red Drum in Wassaw Sound (Chatham County, GA). This project was started with the goal of learning about behavior, primarily the age and size of Red Drum as they emigrate from estuaries and move offshore. This includes information about habitat use within estuaries and fate of Red Drum in sounds. Autonomous acoustic telemetry is the use of stationary, passive receivers (Vemco<sup>™</sup> VR2W) to monitor the movements of animals tagged with coded acoustic transmitters (Vemco<sup>™</sup> V13 & V16) 24 hours/day. These tags are internally implanted and can have battery lifespans of up to 6 years. Fewer telemetry tags are needed to collect a similar amount of data as compared to conventional tags.

Acoustic telemetry studies can provide some of the same types of information as conventional tagging studies with the added benefit of providing more detailed information about specific movements, seasonality, aggregation areas, home ranges, and interstate migrations. Collecting information from telemetry tags does not rely on anglers to recapture fish that have been tagged. Instead, information is logged by underwater receivers which are retrieved and downloaded routinely. These receivers can be placed within the study area or can be deployed as part of a separate study in a different region.

Tags and receivers are compatible across different studies. For example, a fish tagged in Georgia can be tracked by receivers deployed by other researchers in South Carolina or Florida, if the fish migrates into those areas. This makes the technology useful for studying both local movements as well as long range migrations.

## Capture and Implantation Techniques

Fish are captured using conventional hook and line techniques to minimize handling stress. Once caught, fish are placed in a temporary holding ring, then brought onboard for implantation. Fish are placed in a V-shaped cradle and submerged in a live well system that keeps their head and gills underwater but exposes their ventral surface. A scalpel is used to make a 3-4 cm incision mid-body of the fish and slightly offset from the ventral midline. Then, a sterilized acoustic transmitter is inserted into the peritoneal cavity and the incision is closed with an absorbable Vicryl<sup>™</sup> suture. After surgery, fish are tagged with a conventional dart tag that includes a unique number and instructions for reporting in the event of an angler recapture. Finally, fish are evaluated for condition and released near the original capture site.

#### Study Area

In fall 2019, an array of receivers was established in Wassaw Sound to continuously monitor fish movements throughout estuary. Since then, 12-14 receivers were operational in the Wassaw Sound array. An additional receiver array has been established in St. Simons Sound, but results are not yet available.

Receivers were deployed using a 2.4 m (8 ft) piece of 5mm (2 in) aluminum channel tube bolted directly to a piling or fixed structure, approximately 1 m above the mean low water mark. The receiver was then bolted to the bottom of the channel tube and submerged. This technique allowed receivers to be maintained and serviced routinely from small vessels. Additional receivers may be added to the array as needed to fill in any coverage gaps as the project continues. Deployed receivers continuously monitored the area for telemetered fish and when those fish are present, receivers recorded the date, time, and unique ID for each fish within range (approx. 300 m).

In addition to the Wassaw array CRD maintains an array of 24 autonomous acoustic receivers in Georgia's nearshore and offshore waters along St. Simons Island. The purpose of the Coastal Receiver Array (CRA) project is to track the movements of coastal migratory animals tagged with Vemco<sup>™</sup> telemetry tags. The array consists of a nearshore component where 8 VR2W receivers are attached to navigation buoys along the St. Simons shipping channel and an offshore component consisting of 16 VR2W receivers anchored to the seafloor, ranging from 6-24 miles offshore. This array is beneficial to the Wassaw project because it will capture any movements of Red Drum that move south from the Wassaw array.

## **Regional Collaborations**

Fish movement is often unpredictable, and the direction or distance fish travel can be unexpected. Fortunately, CRD is an active participant in the FACT Network; a collaborative partnership among researchers representing 99 different organizations and 283 members, all conducting acoustic telemetry research. Members of FACT collaborate on projects, share data and exchange design concepts on a variety of projects including site fidelity studies, habitat preference, and investigations into seasonal migrations of fishes. Collaborators all agree to use similar equipment, locate receivers in priority areas and share data with the proper owners (recognized as the person that deployed the tag). By participating in the consortium, researchers have access to a network of more than 1,500 receivers distributed throughout freshwater and marine habitats (both inshore and offshore) ranging from the Dry Tortugas to the mid-Atlantic. Any movements of Red Drum outside of Georgia will likely be captured and recorded by another participating researchers' array and shared.

The first download of array receivers was conducted spring 2020 and periodically after that. Data from this study will help improve the understanding of habitat use, seasonality, and movements of Red Drum in coastal Georgia. This project will be used as a template for future acoustic projects on other species and/or other systems throughout Georgia. Specifically, for Wassaw Sound, the Escapement Project will give us an idea about the fate and behavior of Red Drum as it relates to angler activity. This information, in conjunction with information from the Cooperative Angler Tagging Program, will help us improve our management efforts.

# Cooperative Angler Tagging (CAT)

# **Introduction**

Georgia's CAT project began in 1987 and was created to involve anglers in tagging adult Red Drum as part of in-house research on the species. Tagging has proven to be a useful tool for promoting fish conservation as well as collecting valuable data on movement and migration, growth rates, habitat preference, and post-release survival. Partnering with recreational anglers is an efficient and cost-effective way for researchers to collect fisheries data and often creates a sense of ownership towards fisheries management decisions.

From 1987 through 2020, around 200 cooperating anglers tagged and released over 10,000 Red Drum. The number of cooperating anglers has changed from year to year and does not correlate with the number of fish that will be tagged each year. The number and species of fish tagged has varied over time as research objectives and staff have changed.

For 2020, several improvements were made to the CAT project to improve and enhance the project. Two new tag types were introduced, high reward tags and double tags, with specific purposes for each. High reward (\$100 cash value) tags are used to obtain estimates of tag reporting rate while double tags provide estimates of tag retention. Past studies have produced estimates of these rates, but these may change over time. In addition to adding new tags, cooperative angler tags were being supplemented by CRD biologists tagging during the course of normal survey operations. The goal was for biologist tagging to fill in size and geographic gaps in angler tagging to increase the number of tags for anglers to return and further improve our estimates.

# **Ongoing Project Results**

#### **MSPHS**

#### Gill Net Survey

Since 2009, annual catch per unit of effort (CPUE) has varied widely for Red Drum in the gill net survey ranging from a survey low of 0.33 fish/set in 2020 to a survey high of 1.55 fish/set in 2010 (Figure 6). The Altamaha River System and Wassaw Sound have traditionally shown similar trends through the years, with some exceptions. One thing to keep in mind is that the MSPHS gill net survey is designed to target juvenile Red Drum. The mean size of fish caught in the survey is 282 mm (11.1 in) fork length (Figure 7). The survey samples Red Drum before they recruit into the recreational fishery and are available for harvest. Essentially this survey was a measure of annual recruitment and was largely driven by spawning success and environmental impacts on larval/juvenile fish survivability through the winter/spring.

# Trammel Net Survey

Although designed for Spotted Seatrout, the trammel net does encounter Red Drum of varying sizes. This provides information about the Red Drum fishery as fish enter the recreational fishery ("slot") and are impacted by anglers. Red Drum CPUE was generally lower and not as consistent between systems as the gill net survey (Figure 8). The mean size of Red Drum sampled in the trammel net survey was 393 mm (15.5 in) fork length (Figure 9). Most fish sampled during the survey were those smaller reds that are just entering the recreational slot and were subject to

harvest. Larger/older fish can be captured by the gear and were sometimes sampled giving us a small glimpse into the status of the fishery after the impacts from recreational fishing.

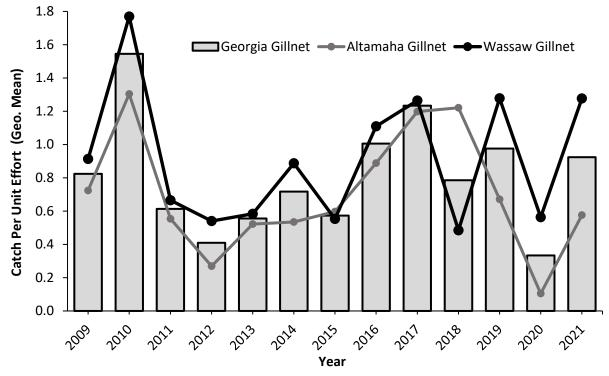


Figure 6. CPUE (geometric mean) of Red Drum captured in Georgia in the Gill Net Survey 2009 – 2021. Vertical bars represent Georgia mean, gray line represents Altamaha River System and black line represents Wassaw Sound.

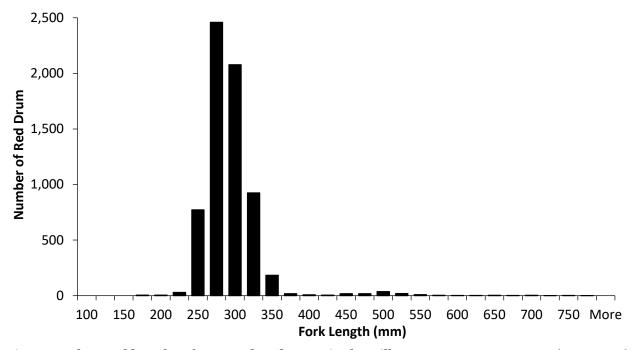


Figure 7. Observed lengths of captured Red Drum in the Gill Net Survey 2003 – 2021 (N = 6,620)

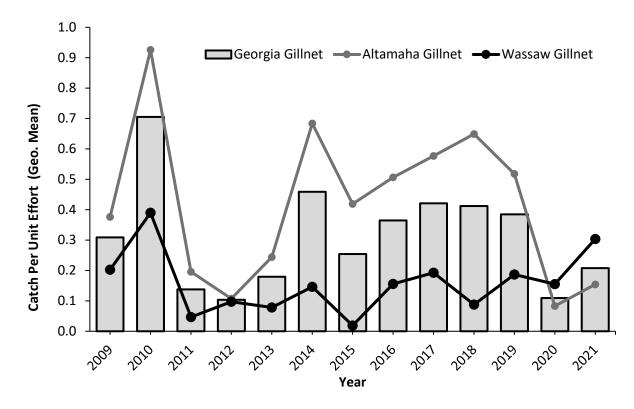


Figure 8. CPUE (geometric mean) of Red Drum captured in Georgia in the Trammel Net Survey 2009 – 2021. Vertical bars represent Georgia mean, gray line represents Altamaha River System and black line represents Wassaw Sound.

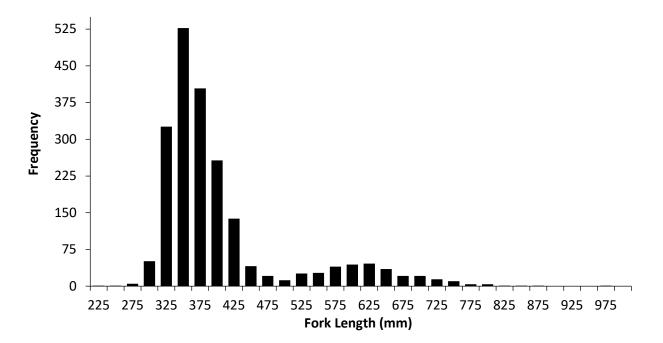


Figure 9. Observed lengths of captured Red Drum in the Trammel Net Survey 2003 - 2021 (N = 2,091).

## **MSCRP**

To date, more than 83,000 sportfish carcass samples have been donated. From that, 15,482 Red Drum have been sampled with a mean of 619 donations per year (Figure 10). Because it was voluntary, data from the carcass program cannot be reliably used to provide an index of harvest, but annual numbers may correlate with other surveys. There were strong seasonal patterns in size and numbers of fish donated to the MSCRP. The most and smallest fish tended to be caught in late summer into fall, while fewer, larger fish were caught in the first half of the year. Red Drum were donated every month with most occurring September through December (Figure 11). The mean size Red Drum donated since 1997 was 404.2 mm fork length (FL; 15.9 inches) (Figure 12). Most fish donated to the project were between age-0 and age-3 (Figure 13). Mean age of harvested Red Drum varied throughout the year, with the youngest mean fish (0.64 year old) observed in September and oldest mean fish (1.65 years old) in June (Figure 14).

Angler donations under both a 14-27 inch and a 14-23 inch slot limit showed little difference in the mean size of Red Drum donated at 407.3 mm (16.0 in) FL and 403.6 mm (15.9 in) FL, respectively.

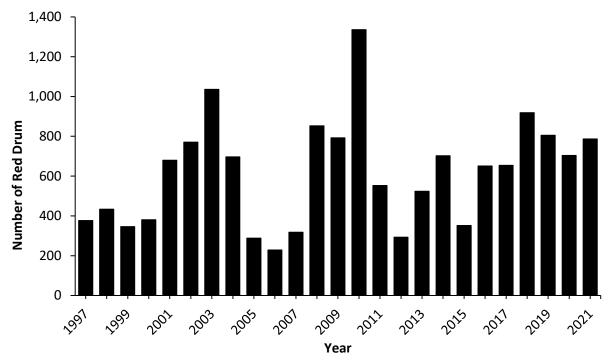


Figure 10. Red Drum donated to the Marine Sportfish Carcass Recovery Project per year 1997 – 2021 (N = 15,482).

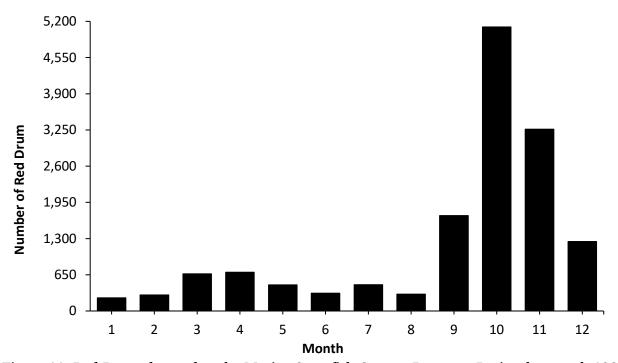


Figure 11. Red Drum donated to the Marine Sportfish Carcass Recovery Project by month 1997 -2021 (N = 15,489).

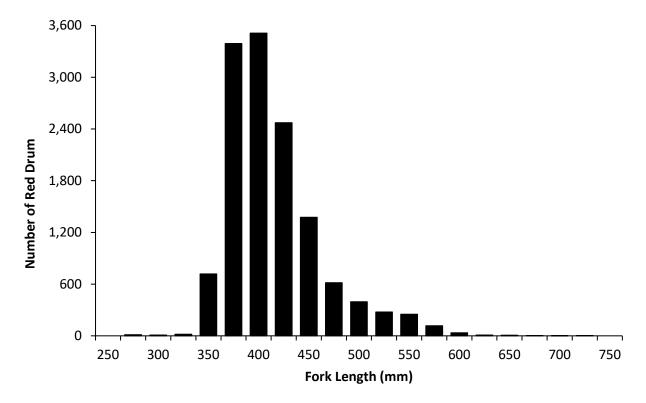


Figure 12. Fork length (mm) of Red Drum donated to the Marine Sportfish Carcass Recovery Project 2002 – 2021.

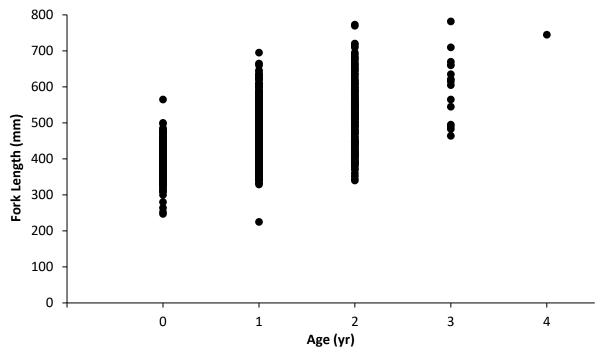


Figure 13. Age, estimated using otoliths, of Red Drum donated to the Marine Sportfish Carcass Recovery Project 1997 – 2019.

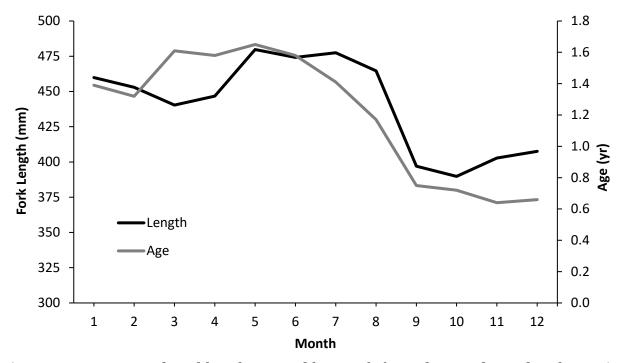
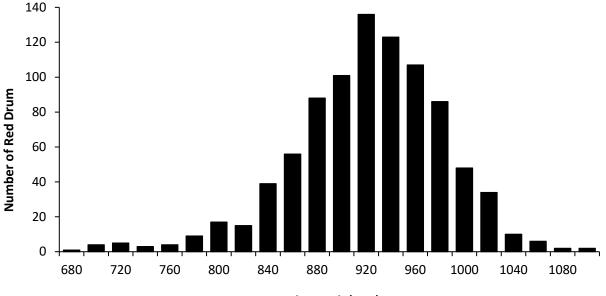


Figure 14. Mean age and total length reported by month for Red Drum donated to the Marine Sportfish Carcass Recovery Project, 1997-2021.

# CLS

The survey has been successful at capturing large, adult Red Drum. The mean FL of Red Drum in this survey was 917 mm (36.1 in) (Figure 15), much larger than that of the MSPHS. Annual CPUE has been variable, but steady over time (Figure 16). The consistent presence of adult Red Drum suggests that younger individuals are successfully surviving and escaping the angling pressure found in inshore waters.



Fork Length (mm)

Figure 15. Length distribution for Red Drum caught in the Coastal Longline Survey, 2006-2021.

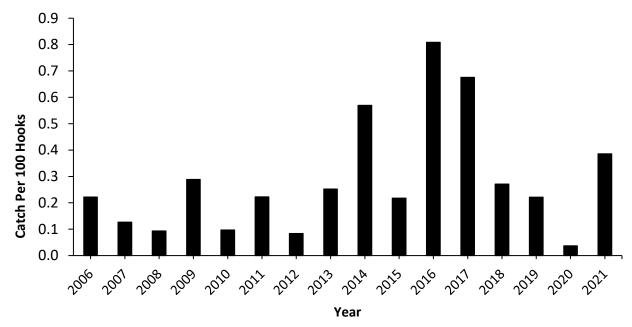


Figure 16. Red Drum CPUE (catch per 100 hooks deployed) by year 2006-2021 in the Coastal Longline Survey. Low estimates in 2020 were a result of vessel issues shortening the sampling season.

## **Red Drum Escapement Project**

The base Wassaw Sound receiver array was established at end of 2019 (Figure 17). Beginning spring 2021, a second array was established in St. Simons Sound. Red Drum will be tagged in this sound system as well to provide greater regional coverage for the study. As of spring 2022, a total of 40 Red Drum had been acoustically tagged in Wassaw Sound (345 mm FL – 680 mm [13.6-26.8 in] FL). Additional fish will be tagged through 2023 as part of this project. The array detected 29 fish through January 2022. Generally, smaller fish were seen to move less and remain in the sound, while larger fish moved more and some were detected offshore in South Carolina. A total of 11 of the tagged fish were caught by anglers, four of which were harvested. One of these was recaptured and released offshore in South Carolina. Eight of the larger tagged Red Drum were detected offshore in other receiver arrays: six in South Carolina and two on the Georgia Offshore Coastal Array, one of which also later moved north to South Carolina.

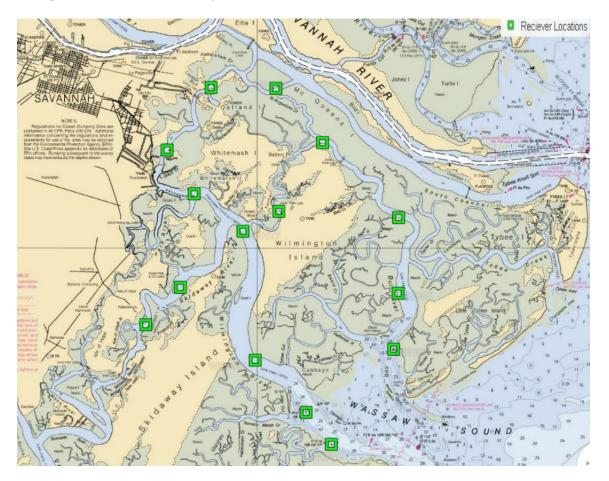


Figure 17. Locations of VR2 passive receiver stations in Wassaw Sound, spring 2021. Receiver number and positions have varied over time as receivers are lost, added, and relocated to improve efficiency.

# CAT

In recent years the number of Red Drum tags deployed by the CAT had increased (Figure 18). A total of 6,138 tags were released since 2018, ranging between 950-1,717 annually. Tag returns also increased, with 857 total during this time. Since 2018, a total of 857 out of 3,936 (22%) tagged Red Drum were recaptured by anglers. Of the recaptures, 536 (62.5%) were legal-

sized, while 315 (38%) were either too small or too large to harvest. For legal-sized Red Drum 244 (46%) were harvested, while 292 (66%) were released (Figure 19). Six fish were not legal size when harvested, but this could also be a result of measurement error by anglers.

Based on tag returns, Red Drum that were recaptured were at large for a mean of 152.8 days (range 1-3,466 days) and mean daily growth was 0.47 mm/day.

Historically cooperative tagging anglers tended to tag larger Red Drum, with a bimodal distribution of fish at the upper end and above the slot (Figure 20). The addition of staff tagging in 2020 improved our tag coverage of Red Drum below and at the lower end of the slot. The mean FL of Red Drum tagged by cooperative anglers was 493 mm (19.4 in), while the mean FL was 423 mm (16.7 in) for staff tagging.

At present, 157 double tags have been released with 16 returns, all having both tags (Table 3). A 2-week tank tag retention study also had 100% retention, suggesting that tag retention was high. A total of 73 high reward tags have been released, with 21 returns. This suggests a tag reporting rate of around 61%, which is very good and similar to previous studies in the state.

Using our recapture, tag retention, and reporting rate information, we could estimate fish mortality rates. Estimates of annual fishing mortality based on tagging ranged from 0.03-0.10 for years 2017-2021 (Figure 21). This mortality rate applies to all tagged fish, not just those that are of legal size.

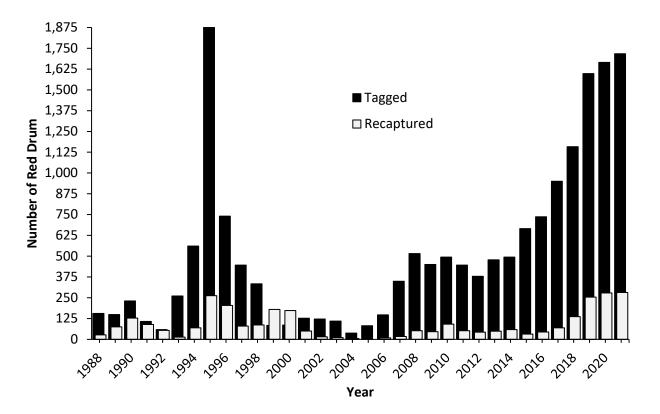


Figure 18. Number of Red Drum tagged and tags returned over the course of the Cooperative Angler Tagging Project 1985-2021.

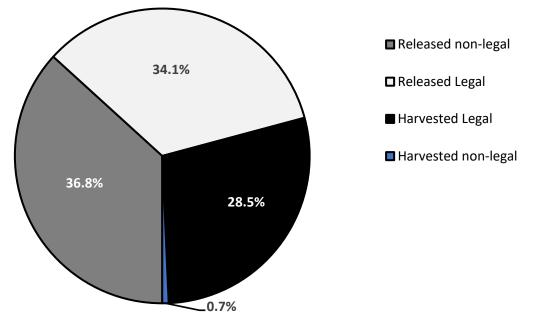


Figure 19. Fate of cooperative angler tagged Red Drum of all sizes caught by anglers from 2020-2021.

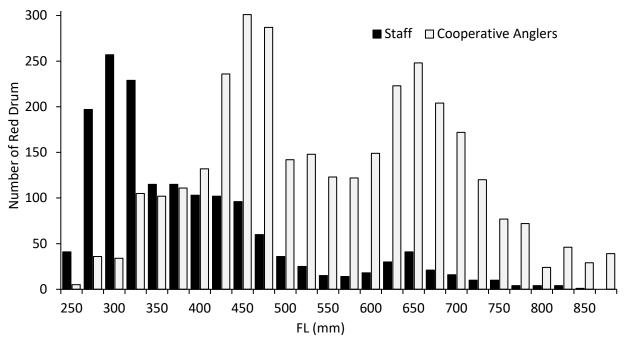


Figure 20. Red Drum size distribution of conventional tags deployed by cooperative anglers and staff taggers in 2018-2021.

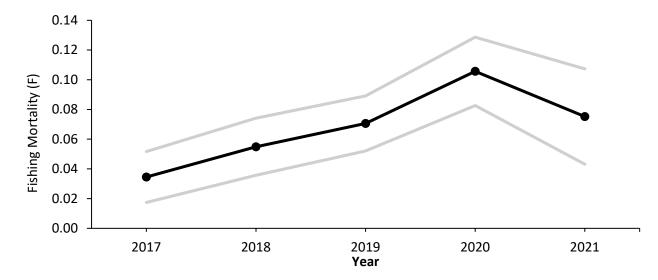


Figure 21. Annual fishing mortality and 95% confidence interval estimates for Cooperative Angler tagged Red Drum from 2017-2021.

Table 3. Number of conventional tags deployed by cooperative anglers and staff taggers
throughout the Georgia coast during 2020-2021. Tags include single and double tags. In addition,
73 high reward tags have been distributed throughout the state by staff taggers, but these are not
included in the totals here.

	<b>Cooperative Taggers</b>			Staff			2020-2021
	Single	Double	Total	Single	Double	Total	Grand Total
Savannah River	13	3	16				16
Wassaw	47	1	48	367	37	404	452
Ossabaw	126		126				126
St. Catherines	109		109				109
McQueen Inlet	30	11	41				41
Cabretta Inlet	1		1				1
Sapelo	361	62	423	29	5	34	457
Doboy	94	5	99	63	7	70	169
Altamaha	28		28	7		7	35
Hampton River	27		27	59	6	65	92
Village Creek	44		44	5	1	6	50
St. Simons	349	22	371	117	22	139	510
St. Andrew	86	1	87	201	17	218	305
Cumberland	111		111	31	3	34	182
Offshore	4		4				4
·	1,430	105	1,535	499	52	551	2,585

# 2017 Saltwater Angler and Guide Satisfaction Survey

During 2017, CRD contracted with an independent research company, Responsive Management, to conduct a telephone and online survey of Georgia resident saltwater anglers and guides to determine their participation in various types of fishing, their satisfaction levels, and their attitudes toward CRD management with an emphasis on Red Drum and Spotted Seatrout. Responsive Management used a sample of Georgia residents possessing a DNR Saltwater Information Program permit which is required for anglers fishing in saltwater. All statelicensed resident saltwater fishing guides were also invited to participate in the survey.

The survey resulted in 1,965 completed interviews by recreational saltwater anglers from 124 Georgia counties. The median age for this group was 49 years, and the majority was male. Most had been saltwater fishing in Georgia for 16 years or more. Of the 134 guides, 62% completed the survey with most having 13 years or more of experience. The results of the survey demonstrated some differences between angler and guide groups.

A majority of participating anglers (54%) said they typically fish for Red Drum in Georgia and most guides (80%) fish for Red Drum with their clients. The survey asked about four motivations for fishing for Red Drum and anglers rated the activity of releasing fish above the three options related to catching fish: catching fish for food, catching lots of fish, and catching large fish. A majority of Red Drum anglers were satisfied with their Red Drum fishing in the past 12 months: 75% were satisfied, while only 13% were dissatisfied. Among guides, 73% were satisfied and 24% were dissatisfied.

When asked about legal-size fish, nearly a quarter of Red Drum anglers (23%) release all or nearly all of the Red Drum they catch, while 14% said they keep all the Red Drum they catch. Overall, anglers release half of their catch of Red Drum. Guides indicated that their clients release legal Red Drum much more frequently than not.

Currently, the creel limit for Red Drum in Georgia is five per day per person, with a 14- to 23-inch-slot-length limit and no closed season. Red Drum angler satisfaction with these regulations far exceeded dissatisfaction: 72% are satisfied, while 16% are dissatisfied. Conversely, Red Drum guides are more dissatisfied (53%) than satisfied (44%) with the regulations.

The survey provided a choice of slot-size ranges for Red Drum and asked respondents to select a preference. Red Drum anglers most frequently selected a slot size of 14 to 25 inches (27% chose this), while guides most frequently chose 15 to 23 inches (28%). Over half of Red Drum anglers (56%) would like the creel limit to remain at five fish per person. The response with the second highest percentage was six to ten fish (26%). A total of 51% of Red Drum guides preferred either two or three fish with a three fish median.

## 2021 Saltwater Angler and Guide Satisfaction Survey

In January 2022, CRD again contracted with Responsive Management to conduct a new survey to reassess and update the findings of the 2017 survey. Questions in this survey covered fishing year 2021 and were kept as close as possible to the 2017 survey to allow comparisons between the two. In addition to Red Drum, questions were also asked about Spotted Seatrout, Southern Flounder, and Sheepshead.

The survey resulted in 2,026 completed interviews by recreational saltwater anglers from 144 Georgia counties. The median age for this group was 54 years, and the majority was male. Most had been saltwater fishing in Georgia for 15 years or more. Of the 194 guides, 55% completed the survey with most having 8 years or more of experience. Results of this survey show declining satisfaction among both groups.

"Almost two thirds of red drum anglers are satisfied with their red drum fishing (62%), but almost a quarter are dissatisfied (24%). Satisfaction is greater for the average size (60%) than the number (55%) of red drum. Nonetheless, both have substantial percentages who are dissatisfied: 31% are dissatisfied with the number of red drum that they are catching, and 21%

are dissatisfied with the average size. The more avid red drum anglers have a higher percentage being dissatisfied. Among guides, 44% are satisfied but 48% are dissatisfied with red drum fishing. Regarding the number, 42% of guides are satisfied compared to 54% who are dissatisfied. Satisfaction is higher for the average size of red drum, as 53% are satisfied and 40% are dissatisfied.

About equal percentages of anglers release no red drum (19%) or release all or nearly all red drum (21%). The median percentage released by anglers is 50%. Most saltwater anglers release fish because they practice catch and release, but about a third who release do so because they have enough fish, about evenly divided between those who have reached their limit and those who may have not reached their limit but just do not want more fish.

The survey asked about targeting large red drum of more than 36 inches: 35% of red drum anglers do. These anglers were asked follow-up questions about using conservation measures (circle hooks and short leader lines). The overwhelming majority of those who target large red drum use circle hooks (87% do so), and 54% also use short leader lines.

The survey explained the current regulations to respondents (5 per day per person with a 14- to 23-inch slot limit with year-round harvest) before asking about satisfaction or dissatisfaction with the red drum regulations. About two thirds of anglers are satisfied (65%), while about a quarter are dissatisfied (23%). Among guides, dissatisfaction (62%) with the current red drum regulations far exceeds satisfaction (32%). Regarding preferences for slot sizes, no single choice emerges among anglers or guides. By far, among red drum anglers, the most common desired daily creel limit for red drum is 5 fish.

Among red drum anglers, there is more support for (58%) than opposition to (20%) to the establishment of a vessel limit for red drum. Guides have even higher support: 77% support it, while 13% oppose it."<sup>1</sup>

# **Regional Consultation**

In January 2022 the Georgia Chapter of the American Fisheries Society held a Red Drum Management Symposium at its annual meeting on Jekyll Island. Representatives from CRD, South Carolina Department of Natural Resources and Florida Fish and Wildlife Conservation Commission were invited to speak about Red Drum Management in their respective states. The symposium highlighted some of the similarities and differences between Red Drum population and management issues in each state. These included fishing pressure, shifts in fish targeting, habitat quality, population growth, and coastal development. It was apparent that even though Red Drum are a regional stock, each state has its own drivers behind management and regulation decisions.

# Discussion

Our surveys provide important insight into Red Drum population status and the fishery. Based on our survey information, it appears that the trend of the Red Drum population available to anglers in Georgia is stable over time but exhibits annual variability, resulting in inconsistent numbers of legal-sized fish available to anglers in any given year. This was similar to the observations of the regional stock assessments.

An interesting observation was that there were similar patterns in trends of our various surveys (Figure 22). For example, 2012 was a low year for all surveys. This was an important observation that suggested the surveys are all capturing the same overall signal in the population.

<sup>&</sup>lt;sup>1</sup> Responsive Management, Georgia Saltwater Anglers' and Captains' Attitudes Toward Saltwater Fishing Issues, 2022, pp. 137.

Having a clear trend with consensus among surveys reduces the uncertainty for managers when making decisions. It also means that our surveys are effective in monitoring the population.

Environmental variability may play an important role in annual Red Drum abundance at local levels. The trend agreement in the case of the CLS and MSPHS surveys, which assess two different life stages of Red Drum, was noteworthy. The expectation was that there would be a lag, where a low year for the CLS, which samples adults, would be followed by a low year for the MSPHS, sampling young-of-year recruits. This would suggest that there was not a spawner-recruit relationship between these surveys, but some different annual relationship. Also worth noting, in some years, especially 2012, Red Drum harvest in Mid-Atlantic states were estimated to be at record highs, suggesting that there could be regional population dynamics at play.

A majority (65-75%) of harvested Red Drum were sized in the lower half of the slot and a majority of harvest of these smaller fish tended to occur in late-summer into fall. Both the MSCRP and MRIP catch data showed the same length patterns for harvested fish. This harvest characteristic was not observed as strongly in other states, even when regulations were similar. These patterns extend back in time to the 1990s, when prior length regulations were in place (Figure 2). The reason for this pattern was unclear, but likely was related to a combination of growth, habitat use, and behavior of juvenile Red Drum at smaller legal sizes and angler practices. To summarize, smaller Red Drum may be easier to catch in greater numbers than larger Red Drum and those who target them are more likely to harvest them. Despite the concentration of harvest effort on smaller sizes, larger legal fish do appear to persist in the estuaries and to enter the ocean, based on MSCRP, tagging data, and the CLS.

The majority of Red Drum donated to the carcass project were age-0 to -2 with some age-3 fish. This means that harvest pressure was only distributed across 4 different age classes. Based on our tagging data, this fishing pressure does not appear to be oppressive and was similar to estimates from the regional stock assessments. Since Red Drum can live to over 60 years, they are only subject to intense fishing pressure for a short period of their life. It is important to remember that Red Drum populations are resilient to recruitment variability as a result of their long lifespan and protection from harvest at larger sizes. Results from MSPHS suggest juvenile populations have been relatively stable from 2009-2019. Although a downward trend was noted in 2020, an increase occurred in 2021. This suggests that even when recruitment is poor in a single or several years, there are still sufficient adults in the population to support reproduction.

The regional MRIP CPUE data (Figure 3) suggested that there are no strong differences between fishing CPUE in the northern and southern regions of the state. While there could be local depletion of Red Drum populations in heavily fished areas, like Wassaw Sound, the data do not support this hypothesis between larger coastal Georgia regions. Estimates of CPUE through MRIP were relatively steady for the entire state (Figure 1). As we collect more data through the tagging and escapement projects, we may be able to tease out more of this regional variation.

The variability in the CAT project over time limited the usefulness of previous years of tagging; however, the recent improvements to the project will be valuable going forward and can possibly be used in more recent years to provide estimates. Tag returns were already providing some valuable information and our mortality estimates were similar to the estimates from the most recent stock assessment. Our tagging estimates will continue to improve as time passes and more tags are returned. Similarly, the Escapement Project will provide significant results as it continues to expand. Data from both of these projects can be combined to provide important estimates of mortality, movement, and angler behavior as time passes.

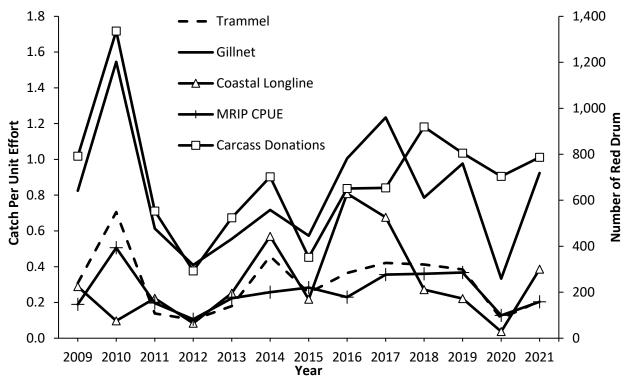


Figure 22. Trends from several Coastal Resources Division surveys showing similarity in Red Drum trends over time, despite sometimes sampling different portions of the population, 2009-2021.

# Conclusion

The goal of CRD's multiple projects is to provide a comprehensive picture of Georgia's Red Drum population. Each of the previously described projects provide a specific component of information. The MSPHS provides relative abundance estimates of age-0 and age-1 Red Drum, those that are just recruiting to the fishery. The CLS provides information on the presence of adult Red Drum in near- and off-shore state waters. The MSCRP provides information on the size and age of Red Drum harvested by recreational anglers. With the recent enhancements, the CAT project provides information about Red Drum movement, growth, fishing mortality, and angler behavior. Finally, the Escapement Project provides information about Red Drum survival, escapement from the sounds, and broader regional movement.

With regard to the current Red Drum population status in Georgia, there is a great deal of annual variability. Our surveys were able to detect the low 2020 numbers that may have been responsible for generating some of the public response that led to current concern. Numbers in 2021 rebounded to more of an average level. Looking through time, this is typical of Red Drum in Georgia, but it's also not possible to predict the number of Red Drum that will be encountered in 2022 surveys. It is important moving forward that we continue to closely monitor the population to watch for longer-term trends.

Results of the 2017 Angler and Guide Satisfaction Survey showed generally positive angler opinions about the state of the fishery and management, although these declined somewhat in the 2021 survey. Some of the issues with angler satisfaction may be related to changes in angler preferences. A catch-and-release ethic may be becoming more prevalent over harvest-oriented fishing. Effort, as measured by MRIP, has been increasing steadily in Georgia over time, and this may also be impacting the availability of fish to anglers. Increased targeting of adult Red Drum is a concern as this has greater impacts to mature spawning fish. Interest in this fishery has been observed here and in other states and, even though it is a non-harvest fishery, increased handling and discard mortality is detrimental to the health of the population.

Red Drum abundance in Georgia and the southeast region are likely driven by broad environmental conditions. Threats to Red Drum populations include impairment of habitat due to coastal development and pollution, increased overall fishing effort, increased targeting of adults in catch-and-release fisheries, and possible regional shifts due to climate. In light of these factors, it is important that CRD continues to closely monitor Red Drum.

Even with the data available to us, there are still areas of uncertainty with regard to aspects of Red Drum populations. Some of these include estimates of annual recruitment (how many young fish result from eggs that are produced), age and survival of older fish that have moved offshore, and detailed local water quality conditions in sounds. These information gaps do not limit our ability to manage Red Drum populations, but they do limit our ability to perform more complex analyses, such as stock assessments. This is a major reason why we do not perform a state specific stock assessment for Red Drum, although we do contribute a large amount of Georgia data to regional assessments performed by ASMFC. The next ASMFC Red Drum stock assessment has already begun and is scheduled to be completed in 2024.